Pursuant to due call and notice thereof, a regular meeting of the North Mankato City Council was held in the Municipal Building Council Chambers on May 2, 2016. Mayor Dehen called the meeting to order at 7:00 p.m. asking that everyone join in the Pledge of Allegiance. The following were present for the meeting: Mayor Dehen, Council Members Steiner, Norland, Freyberg and Spears, City Administrator Harrenstein, Attorney Kennedy, City Planner Fischer and Deputy City Clerk Anderson. Absent: Public Works Director Swanson.

### Approval of Agenda

Council Member Spears requested that Agenda Item #D Consider Setting Public Hearing on Abatement of Public Nuisance at 831 Nicollet Avenue be removed from the Consent Agenda for separate consideration. Council Member Norland moved, seconded by Council Member Steiner, to approve the agenda as presented with Item #D Consider Setting Public Hearing on Abatement of Public Nuisance at 831 Nicollet Avenue removed from the Consent Agenda for separate consideration. Vote on the motion: Steiner, Norland, Freyberg, Spears and Dehen, aye; no nays. Motion carried.

### **Approval of Minutes**

Council Member Norland moved, seconded by Council Member Freyberg, to approve the minutes of the Council meeting of April 18, 2016. Vote on the motion: Steiner, abstain; Norland, Spears and Dehen, aye; Freyberg nay. Motion carried.

### Consent Agenda

Council Member Norland moved, seconded by Council Member Freyberg, to approve the Consent Agenda which included:

- A. Bills and Appropriations.
- B. Res. No. 42-16 Approving Donations/Contributions/Grants.
- C. Consider Approving Audio and Large Group Permit for the Talamantez/Hed Wedding on September 2, 2016 from 8 a.m. to 8 p.m. at Spring Lake Park Shelter #2.

Vote on the motion: Steiner, Norland, Spears and Dehen, aye; Freyberg, nay. Motion carried.

#### **Public Comments**

Tom Hagen, 927 Lake Street, appeared before Council and stated he has had no contact from the City to set up a test for the noise issue with speakers in the park and asked for testing prior to the City creating a new audio permit. Mr. Hagen also questioned why the Tschohl property was not listed as an item to choose from on the resident questionnaire. Mayor Dehen stated no one has been able to raise the money to purchase the property and the land owner has made it clear they will not sell the property to the City or to the Friends of North Mankato.

Barb Church, 102 Wheeler Avenue, appeared before Council asking them to create a list of criteria to guide internal decisions and procedures. Ms. Church asked about Administrator Harrenstein's review.

<u>Phil Henry, 1300 Noretta Drive</u>, appeared before the Council and asked about items on the claims list. Mr. Henry stated he would like the list to give more detail.

### Consider Setting Public Hearing on Abatement of Public Nuisance at 831 Nicollet Avenue

Attorney Kennedy stated the City has adopted a new code enforcement policy which includes a process for the abatement of nuisances. Attorney Kennedy noted the process begins at the City Staff level and if there is no resolution; cases are forwarded to the City Attorney's office for review.

Attorney Kennedy stated that at this time the Council needs only to set the Public Hearing with notice given that would allow a full hearing on the matter. Attorney Kennedy stated over the next two weeks information will be provided to the Council on the public nuisance at 831 Nicollet Avenue with a proposed resolution that would authorize the City Attorney's office to move forward with the District Court if the Council deems it necessary. Attorney Kennedy noted the property owner will be notified by letter of the Public Hearing. Council Member Spears asked if letters sent to the property owner are sent certified requiring a signature. Planner Fischer noted the letters are sent registered. Administrator Harrenstein stated that moving forward, staff will be instructed to send these types of letters certified. Council Member Freyberg moved, seconded by Council Member Steiner, to set a Public Hearing for May 16, 2016 on Abatement of Public Nuisance at 831 Nicollet Avenue. Vote on the motion: Steiner, Norland, Freyberg, Spears and Dehen, aye; no nays. Motion carried.

### City Administrator and Staff Comments

Administrator Harrenstein reported valuable feedback has been received from both the Brewing Ideas and Belgrade Avenue Planning meetings. Administrator Harrenstein noted the next Brewing Ideas meeting will be held on May 10, 2016 at Fire Station #2 on Howard Drive. Council Member Spears inquired if any residents had mentioned the Tschohl property on the write-in portion of the resident questionnaire. Mr. Harrenstein reported it was mentioned and a full report will be provided on the comments received from the meetings and the questionnaire.

### **Mayor and Council Comments**

Mayor Dehen reported Coffee with the Council will be held Saturday, May 7, 2016 at 10:00 a.m. at Culver's. An initial draft of the City's Complete Streets map will be available at the meeting for public review and comment.

#### **Public Comments**

Mark Haack, 713 Bennett Street and co-owner of 831 Nicollet Avenue, appeared before Council and stated he has never seen any letters the City has sent to him regarding 831 Nicollet Avenue. Mr. Haack stated he has spoken with City Planner Fischer about the issues and has removed some items from the property. Mr. Haack invited staff to meet him at the property to show him the items that need to be resolved. Administrator Harrenstein noted the City will continue to move forward with the abatement policy process; however, staff is willing to meet with the homeowner.

There being no further business, on a motion by Council Member Norland, seconded by Council Member Freyberg, the meeting was adjourned at 7:25 p.m. to a closed session.

	Mayor	
Deputy City Clerk		

## Claims List - Regular By Vendor Name

City of North Mankato, MN

Date Range: 5-16-2016

Vendor Number		Payment Date	Payment Type	Discount Amount	Payment Amount	Number
Bank Code: APB	**Void**	05/03/2016	Regular	0		94670
	**Void**	05/03/2016	Regular	0	*	84679 84682
	**Void**	05/16/2016	Regular	0	-	84723
00009	A-1 KEY CITY LOCKSMITHS, INC	05/16/2016	Regular	0	160.80	84689
00101	AT&T MOBILITY	05/16/2016	Regular	0	25.89	84690
00101	AUDIO EDITIONS	05/16/2016	Regular	0	297.98	84691
00123	BATTERIES+BULBS	05/16/2016	Regular	0	99.10	84692
00137	BENCO ELECTRIC COOPERATIVE	05/03/2016	Regular	0	26,603.39	84678
00174	BOLTON & MENK, INC.	05/16/2016	Regular	0	53,707.00	84693
00175	BOOKPAGE	05/16/2016	Regular	0	480.00	84694
00187	BRANDT, INC.	05/16/2016	Regular	0	857.05	84695
00216	C & S SUPPLY CO, INC.	05/16/2016	Regular	0	455.40	84696
00221	CARGILL, INC.	05/16/2016	Regular	0	13,822.13	84697
00227	CARQUEST AUTO PARTS STORE	05/16/2016	Regular	0	158.63	84698
00241	CHARTER COMMUNICATIONS	05/09/2016	Regular	0	403.96	84685
00258	CITY OF MANKATO-WATER BILL	05/16/2016	Regular	0	22.51	84699
02058	CONSOLIDATED COMMUNICATIONS	05/09/2016	Regular	0	3,507.15	84686
00305	CROP PRODUCTION SERVICES, INC.	05/16/2016	Regular	0	242.04	84700
00310	CRYSTEEL TRUCK EQUIPMENT, INC	05/16/2016	Regular	0	150.00	84701
00311	CULLIGAN WATER CONDITIONING	05/16/2016	Regular	0	47.25	84702
00337	DEMCO, INC.	05/16/2016	Regular	0	459.84	84703
00343	DH ATHLETICS LLC	05/16/2016	Regular	0	1,320.39	84704
00344	DIAMOND VOGEL PAINT CENTER	05/16/2016	Regular	0	2,176.60	84705
00348	DIRT MERCHANT, INC.	05/16/2016	Regular	0	98,780.80	84706
00401	EXPRESS SERVICES, INC.	05/16/2016	Regular	0	726.10	84707
00409	FERGUSON ENTERPRISES, INC #1657	05/16/2016	Regular	0	352.23	84708
02321	FIELD TRAINING SOLUTIONS	05/16/2016	Regular	0	295.00	84709
00432	FLEETPRIDE	05/16/2016	Regular	0	16.05	84710
00447	FREE PRESS	05/16/2016	Regular	0	1,363.98	84711
00453	FREYBERG PETROLEUM SALES, INC.	05/16/2016	Regular	0	62.85	84712
00458	FRONTLINE PLUS, INC.	05/16/2016	Regular	0	4,036.99	84713
00462	G & K SERVICES	05/16/2016	Regular	0	300.46	84714
00463	G & L AUTO SUPPLY, LLC	05/16/2016	Regular	0	221.50	84715
00465	GALE/CENGAGE LEARNING	05/16/2016	Regular	0	263.24	84716
00493	GOODWIN, TONY	05/16/2016	Regular	0	637.50	84717
00494	GOPHER STATE ONE-CALL	05/16/2016	Regular	0	320.45	84718
00538	HAWKINS, INC.	05/16/2016	Regular	0	3,509.56	84719
02233	HI-LINE INC.	05/16/2016	Regular	0	56.20	84720
00577	HOLTMEIER CONSTRUCTION	05/16/2016	Regular	0	60,949.42	84721
00600	ICMA RETIREMENT TRUST ROTH IRA	05/11/2016	Regular	0	625.00	84687
00601	ICMA RETIREMENT TRUST-457	05/11/2016	Regular	0	2,690.00	84688
00608	INGRAM LIBRARY SERVICES	05/16/2016	Regular	0	2,051.92	84722
00609	INMAN, RICH	05/16/2016	Regular	0	28.00	84724
00680	J.J. KELLER & ASSOCIATES, INC.	05/16/2016	Regular	0	671.50	84725
00691	KENNEDY & KENNEDY LAW OFFICE	05/16/2016	Regular	0	8,667.64	84726
00720	KWIK TRIP, INC.	05/16/2016	Regular	0	14,355.00	84727
00733	LAKES GAS CO #10	05/16/2016	Regular	0	79.80	84728
00743	LARKSTUR ENGINEERING & SUPPLY, INC.	05/16/2016	Regular	0	43.26	84729
02258	LASER TAG SOURCE	05/16/2016	Regular	0	140.00	84730
02328	LESUEUR PUBLIC LIBRARY	05/16/2016	Regular	0	10.00	84731
00775	LIP WASTE & RECYCLE, ELC	05/16/2016	Regular	0	240.00	84732
00776	LLOYD LUMBER CO.	05/03/2016	Regular	ō	22.43	84680
00776	LLOYD LUMBER CO.	05/16/2016	Regular	0	1,582.12	84733
00797	MAC TOOLS DISTRIBUTOR	05/16/2016	Regular	ő	392.48	84734
00800	MADDEN, GALANTER, HANSEN, LLP	05/16/2016	Regular	0	154.20	84735
00819	MANKATO FORD, INC.	05/16/2016	Regular	0	224.29	84736
02322	MANKATO MOONDOGS	05/16/2016	Regular	0	210.00	84737
			<b>U</b>	·		

00832	MANKATO TENT & AWNING CO.	05/16/2016	Regular	0	40.00	84738
00839	MARK J. TRAUT WELLS, INC.	05/16/2016	Regular	0	475.00	84739
02329	MARTIN COUNTY LIBRARY	05/16/2016	Regular	0	9.99	84740
00847	MATHESON TRI-GAS, INC.	05/16/2016	Regular	0	285.70	84741
00874	MENARDS-MANKATO	05/16/2016	Regular	0	113.50	84742
00893	MILL SUPPLY, INC.	05/16/2016	Regular	0	16.40	84743
00902	MINNESOTA IRON & METAL CO	05/16/2016	Regular	0	52.32	84744
00940	MINNESOTA RURAL WATER ASSOCIATION	05/16/2016	Regular	0	275.00	84745
00910	MINNESOTA VALLEY TESTING LAB, INC.	05/16/2016	Regular	0	626.25	84746
00956	MINNESOTA WASTE PROCESSING CO.	05/16/2016	Regular	0	40,878.94	84747
02323	MOBOTREX	05/16/2016	Regular	0	675.00	84748
00985	MOSS & BARNETT	05/16/2016	Regular	0	3,457.00	84749
00997	MTI DISTRIBUTING CO	05/16/2016	Regular	0	548.15	84750
01003	MUNICIPAL BUILDERS, INC.	05/16/2016	Regular	0	44,504.65	84751
01009	NAPA AUTO PARTS - MANKATO	05/16/2016	Regular	0	87.83	84752
01031	NEW ULM JOURNAL	05/16/2016	Regular	0	215.80	84753
01033	NEWMAN TRAFFIC SIGNS	05/16/2016	Regular	0	1,172.24	84754
01036	NICOLLET COUNTY RECORDER/ABSTRACTER	05/16/2016	Regular	0	46.00	84755
01035	NICOLLET COUNTY SHERIFF'S OFFICE	05/16/2016	Regular	0	243.67	84756
01052	NORTH CENTRAL INTERNATIONAL	05/16/2016	Regular	0	817.53	84757
02324	NORTHERN POWER PRODUCTS, INC.	05/16/2016	Regular	0	75.15	84758
01083	OVERDRIVE, INC.	05/16/2016	Regular	0	1,995.41	84759
02005	PANTHEON COMPUTERS	05/16/2016	Regular	0	129.80	84760
01090	PARAGON PRINTING, MAILING & SPECIALTIES	05/16/2016	Regular	0	5,751.17	84761
01106	PETTY CASH	05/16/2016	Regular	0	169.78	84762
01133	POWERPLAN	05/16/2016	Regular	0	87.06	84763
01170	RAMY TURF PRODUCTS	05/16/2016	Regular	0	400.00	84764
01191	RELIANCE ELECTRIC OF SOUTHERN MINNESOT	05/16/2016	Regular	0	37.81	84765
01211	RIVER BEND BUSINESS PRODUCTS	05/16/2016	Regular	0	392.12	84766
02325	RIVER REGION COOPERATIVE - BCA	05/16/2016	Regular	0	1,994.00	84767
01242	SAWATZKY POOLS, INC.	05/16/2016	Regular	0	217.47	84768
02326	SCRAMBLERS 2, LLC	05/05/2016	Regular	0	500.00	84683
01278	SHERWIN-WILLIAMS CO.	05/16/2016	Regular	0	48.49	84769
01295	SNELL MOTORS, INC	05/16/2016	Regular	0	25.77	84770
02264	SPECIAL OPERATIONS TRAINING ASSOCIATION	05/16/2016	Regular	0	500.00	84771
01335	STAPLES ADVANTAGE	05/16/2016	Regular	0	417.25	84772
01337	STAR TRIBUNE	05/16/2016	Regular	0	394.16	84773
01352	STREICHER'S, INC	05/16/2016	Regular	0	722.92	84774
01402	TIRE ASSOCIATES	05/16/2016	Regular	0	425.80	84775
02332	TRAFFICGUARD DIRECT, INC.	05/16/2016	Regular	0	978.00	84776
01431	TWIN CITY STRIPING	05/16/2016	Regular	0	10,455.39	
01433	TYLER TECHNOLOGIES	05/16/2016	Regular	0	12,615.63	
01438	UNIFORMS UNLIMITED INC	05/16/2016	Regular	0	982.99	84779
01466	VANGENDEREN, APRIL	05/16/2016	Regular	0	118.79	84780
01470	VERIZON WIRELESS	05/16/2016	Regular	0	67.91	84781
01477	VIKING ELECTRIC SUPPLY, INC.	05/16/2016	Regular	0	494.03	84782
01515	WELLS FARGO BANK, N.A.	05/16/2016	Regular	0	2,000.00	84783
01517	WELLS FARGO CORPORATE TRUST SERVICE	05/16/2016	Regular	0	123,670.00	84784
01524	WERNER ELECTRIC SUPPLY	05/16/2016	Regular	0	49.16	84785
01525	WEST CENTRAL SANITATION, INC.	05/16/2016	Regular	0	25,497.11	84786
01530	WHELEN ENGINEERING CO., INC.	05/16/2016	Regular	0	177.87	84787
02339	WOLF LANDSCAPING	05/16/2016	Regular	0	7,050.00	84788
01557	XCEL ENERGY	05/03/2016	Regular	0	20,019.20	84681
	SHELTON, NORMA	05/05/2016	Regular	0	57.88	84684

### Bank Code APBNK Summary

	Payable	Payment		
Payment Type	Count	Count	Discount	Payment
Regular Checks	349	108	0.00	622,078.29
Manual Checks	0	0	0.00	0.00
Voided Checks	0	3	0.00	0.00
Bank Drafts	0	0	0.00	0.00
EFT's	0	0	0.00	0.00
•**	349	111	0.00	622.136.17

### All Council

The above manual and regular claims lists are approved by:
MARK DEHEN- MAYOR
KIM SPEARS- COUNCIL MEMBER
DIANE NORLAND- COUNCIL MEMBER
WILLIAM STEINER- COUNCIL MEMBER
ROBERT EREVRERG- COLINCII MEMBER

### RESOLUTION APPROVING DONATIONS/CONTRIBUTIONS/GRANTS

WHEREAS, the Minnesota Statute 465.03 and 465.04 allows the governing body of any city, county, school district or town to accept gifts for the benefit of its citizens in accordance with terms prescribed by the donor;

NOW, THEREFORE, BE IT RESOLVED BY THE CITY COUNCIL OF THE CITY OF NORTH MANKATO, MINNESOTA, that the following donations/contributions/grants are approved as follows:

Donor	Restriction	Amount
Jon Provost	Library Endowment	\$10.00
John Klaber	Library Endowment-Backpack Books	\$15.00
George Traynor	Library Endowment-Books	\$50.00
Delta Kappa Gamma	Library Endowment-Books	\$36.00
Lorraine Hansen	Park Bench and Pavers	\$1,306.34
David Rosenau	Adopt-A-Family Swim Pass Donation	\$40.00
James and Kay Ackil	Adopt-A-Family Swim Pass Donation	\$80.00
Tim and Jeannine Leonhardt	Adopt-A-Family Swim Pass Donation	\$80.00
James and Dolores Portz	Adopt-A-Family Swim Pass Donation	\$40.00
Elaine O Hardwick	Adopt-A-Family Swim Pass Donation	\$40.00
Douglas Sinclair	Adopt-A-Family Swim Pass Donation	\$80.00
Chris and Cynthia Kaufman	Adopt-A-Family Swim Pass Donation	\$120.00
Richard and Susan Cashman	Adopt-A-Family Swim Pass Donation	\$40.00
William Olinger	Adopt-A-Family Swim Pass Donation	\$40.00
Vicki Abraham	Adopt-A-Family Swim Pass Donation	\$40.00
Randy and Sandy Zellmer	Adopt-A-Family Swim Pass Donation	\$80.00
Tim Pietsch	Adopt-A-Family Swim Pass Donation	\$80.00
Daniel and Yvette Burk	Adopt-A-Family Swim Pass Donation	\$40.00
April and Clark Johnson	Adopt-A-Family Swim Pass Donation	\$40.00
William and Ruthann Vihstadt	Adopt-A-Family Swim Pass Donation	\$80.00
David and Sandy Mutch	Adopt-A-Family Swim Pass Donation	\$40.00
Gillian Roberts	Adopt-A-Family Swim Pass Donation	\$40.00
William and Josie Simonette	Adopt-A-Family Swim Pass Donation	\$80.00
Mike and Sheila Skilling	Adopt-A-Family Swim Pass Donation	\$40.00
James Rademacher	Adopt-A-Family Swim Pass Donation	\$40.00

Key City Insurance Agency	Adopt-A-Family Swim Pass Donation	\$120.00
Daniel and Kirstin Cronn-Mills	Adopt-A-Family Swim Pass Donation	\$80.00
Kathryn and Michael Lange	Adopt-A-Family Swim Pass Donation	\$40.00
		\$2817.34

Adopted by the	City Council this	16 <sup>th</sup> day of May 2016.
----------------	-------------------	-----------------------------------

	Mayor	
City Clerk		

### CITY OF NORTH MANKATO PARK PERMIT

This permit does reserve space in a City Park.

PERMIT #: 6 -2016 SHELTER:	SLP #1 FEE: 80.00
TYPE OF EVENT: Company Picnic	_DATE VALID: <u>1-29-16</u> HOURS: <u>2 - 10</u> ρμ
organization: Associated for applicant name: Ryan Kapsi address: 320 Mallard Ln ZIP:	inishing size: 110  ner  1. CITY: MKTO  IE PHONE #: 507-345-5861
AUDIO DEVIC	Small If keg beer, a \$250 deposit and \$25 fee are required.  CES: PA for Bingo 4-6 pm  music or band requires Council approval
PERMIT APPROVED: PERMIT DENIED: REFER TO COUNCIL:	DATE:
The following rules and regulations have been set by	the City Code which apply to all parks and are enforced:
PROHIBITED  * Vehicles are not allowed to be parked or driven on the grass for any reason unless permission is given from the Park Department.  * Pets (Allowed in Benson Park and Bluff Park only. Must be on a 6' leash).  * Glass containers.  * Campfires / Bonfires / Fire rings.  * Snowmobiles, ATVs, golfing, swimming, boating and motorized flotation devices.  * Audio equipment may not be played so loud as to interfere with the reasonable use of the park by others. All audio devices shall end at 8 p.m.	* Personal grills may be brought in.  * Keg beer is allowed only with a permit.  * Fishing/Ice fishing on Ladybug Lake and Spring Lake only.  * Non-motorized canoes and kayaks on Ladybug Lake and Spring Lake. Children under 12 must be accompanied by an adult. Flotation device required.  * Hog roasts are allowed in the parks on hard-surfaced lots only.
I, the undersigned, understand that the park shelter resany reason other than inclement weather making it im shelter reservation will NOT result in a refund of the installation of additional tents or stakes and causes liable for any repairs to service lines.  SIGNED:	fee. If prior approval is not obtained for the
For Office Use Only	

Book

Online

Receipt #

Park

Police



### Minnesota Department of Public Safety Alcohol and Gambling Enforcement Division 445 Minnesota Street, Suite 222, St. Paul, MN 55101 651-201-7500 Fax 651-297-5259 TTY 651-282-6555

## APPLICATION AND PERMIT FOR A 1 DAY TO 4 DAY TEMPORARY ON-SALE LIQUOR LICENSE

Name of organization	Date organiz	ed	Tax exempt number
Minnesota Bicycle Festivals	March 15, 20	01	03-0584841
Address	City	State	Zip Code
3020 Simpson St.	Roseville	Minnesota	55113
Name of person making application	Būsiness ph	one	Home phone
Stacy Hedner	612-801-140	)8	
Date(s) of event	Type of organization		
June 18, 2016	☐ Club ⊠ Charitable	Religiou	s 🗵 Other non-profit
Organization officer's name	City	State	Zip Code
David LaPorte	Roseville	Minnesota	55113
Organization officer's name	City	State	Zip Code
Mike O'Day	Minneapolis	Minnesota	
Organization officer's name	City	State	Zip Code
Paul Merwin	Saint Paul	Minnesota	55117
Organization officer's name	City	State	Zip Code
Stacy Hedner	Minneapolis	Minnesota	55417
If the applicant will contract for intoxicating liquor service give the  If the applicant will carry liquor liability insurance please provide the Nels Dyste at Dyste Williams			
APP  APPLICATION MUST BE APPROVED BY CITY OR COUNTY BEF  City of North Mankato  City or County approving the license  \$140.00  Fee Amount	PROVAL ORE SUBMITTING TO ALCOHOL A	Date Appi Permit D	roved
Date Fee Paid		or County E-	mail Address
			one Number
Signature City Clerk or County Official	City	or County Ph	one Number

ONE SUBMISSION PER EMAIL, APPLICATION ONLY.

PLEASE PROVIDE A VALID E-MAIL ADDRESS FOR THE CITY/COUNTY AS ALL TEMPORARY PERMIT APPROVALS WILL BE SENT BACK VIA EMAIL. E-MAIL THE APPLICATION SIGNED BY CITY/COUNTY TO <u>AGE.TEMPORARYAPPLICATION@STATE.MN.US</u>

# CITY OF NORTH MANKATO REQUEST FOR COUNCIL ACTION



	Department: City Engineer	Council Meeting Date: 05/16/16
TITLE OF ISSUE: Consider Resolution Assessment Project No. 15-02ABCDEF 2	Declaring Cost to be Assessed 2016 Roe Crest Drive Improve	, and Ordering Preparation of Proposed ment Project.
opened on Thursday, May 5th and a tab	e Advertisement for bids for Pulation of the bids is included in	roject NO. 15-02ABCDEF. The bids were
REQUESTED COUNCIL ACTION: Add of Proposed Assessment Project No. 15-0	opt Resolution Declaring Cost D2ABCDEF 2016 Roe Crest Dr	If additional space is required, attach a separate sheet to be Assessed and Ordering Preparation rive Improvement Project.
Motion By: Second By:  Vote Record:  Aye  Norland Freyberg Spears Steiner Dehen	Resolution Ordinal	ING DOCUMENTS ATTACHED  nce Contract Minutes Map  Bid Tabulation Memo
Workshop  X Regular Meeting  Special Meeting	Reference Table Other	e until:

# ON REAL PROPERTY OF THE PROPER

### BOLTON & MENK, INC.

### **Consulting Engineers & Surveyors**

1960 Premier Drive • Mankato, MN 56001-5900 Phone (507) 625-4171 • Fax (507) 625-4177 www.bolton-menk.com

May 10, 2016

John Harrenstein City Administrator City of North Mankato P.O. Box 2055 North Mankato, MN 56002-2055

RE:

2016 Roe Crest Drive Improvements

S.A.P. 150-110-001

City Project No. 15-02-ABCDEF BMI Project No. M18.110603

Dear Mr. Harrenstein,

Bids were received and opened at City Hall on Thursday, May 5<sup>th</sup> at 11:00am for the project referenced above. Four (4) bids were received and the results of the bids are tabulated below:

Bidder	<b>Bid Amount</b>
Holtmeier Construction, Inc.	\$1,043,422.39
OMG Midwest, Inc. (SMC)	\$1,109,605.55
GM Contracting, Inc.	\$1,145,328.62
Geislinger & Sons	\$1,209,196.00
Engineer's Estimate	\$1,107,792.75

The low bidder for the project is Holtmeier Construction, Inc. from Mankato, Minnesota. The low bid is approximately 5.8% below the Engineer's Estimate and 0.2% below the next lowest bidder.

Based on past performance on similar projects in previous years, it is our opinion that Holtmeier Construction, Inc. is qualified to perform the work required under this contract.

The project schedule calls for awarding the bid after the assessment hearing is held. We hereby recommend that Holtmeier Construction, Inc. be awarded the contract based on the bid contract amount of \$1,043,422.39, provided that the assessment proceedings go as expected.

I will be available at the May 16<sup>th</sup> City Council meeting to review this with the council and answer any questions they have. Please feel free to contact me in the meantime.

Sincerely,

BOLTON & MENK, INC.

Daniel R. Sarff, P.E.

City Engineer

DRS/rm

H:\NMAN\M18110603\1 CORRES\C TO OTHERS\110603 RECOMMENDATION LTR.DOCX

### RESOLUTION NO.

# RESOLUTION DECLARING COST TO BE ASSESSED, AND ORDERING PREPARATION OF PROPOSED ASSESSMENT PROJECT NO. 15-02-ABCDEF 2016 ROE CREST DRIVE IMPROVEMENT PROJECT

WHEREAS, bids have been received for Project No. 15-02-ABCDEF, 2016 Roe Crest Drive Improvement Project and the estimated cost for such improvement is \$1,095,594, and the expenses incurred or to be incurred in the making of such improvement amount to \$197,200, so that the total cost of the improvement will be \$1,292,794.

NOW, THEREFORE, BE IT RESOLVED BY THE CITY COUNCIL OF THE CITY OF NORTH MANKATO, MINNESOTA, that the portion of the cost of such improvement to be paid by the City is hereby declared to be \$1,068,794, and the portion of the cost to be assessed against benefited property owners is declared to be \$224,000, and

BE IT FURTHER RESOLVED, that assessments shall be payable in equal annual installments extending over a period of 15 years, the first of the installments to be payable on or before the first Monday in January, 2017 and shall bear interest at the rate of two percent (2%) greater than the average coupon interest rate of the bonds, rounded to the nearest quarter of a percent, from the date specified in the assessment resolution and notices.

BE IT FURTHER RESOLVED, that the City Clerk, with the assistance of the City Engineer, shall forthwith calculate the proper amount to be specially assessed for such improvement against every assessable lot, piece or parcel of land within the district affected, without regard to cash valuation, as provided by law, and he/she shall file a copy of such proposed assessment in his/her office for public inspection.

BE IT FURTHER RESOLVED, that the City Clerk shall upon the completion of such proposed assessment, notify the City Council thereof.

Adopted by the City Council this 16th day of May 2016.

	Mayor
Attest:	
City Clerk	

# CITY OF NORTH MANKATO REQUEST FOR COUNCIL ACTION



Agenda Item: #9B	epartment: City Engineer	Council Meeting Date: 05/16/16
TITLE OF ISSUE: Consider Resolution f Roe Crest Drive Improvement Project.	or Hearing on Proposed Asse	ssment Project No. 15-02ABCDEF 2016
proposed assessment for the cost of the 20	116 Roe Crest Drive Improver must be held where all propo nt. The resolution before you	erty owners will be given an opportunity to
REQUESTED COUNCIL ACTION: Ado 02ABCDEF 2016 Roe Crest Drive Improv		If additional space is required, attach a separate sheet  Proposed Assessment Project No. 15-
For Clerk's Use:  Motion By: Second By:  Vote Record:  Aye  Norland  Freyberg  Spears  Steiner  Dehen	Resolution Ordinal	ING DOCUMENTS ATTACHED  Ince Contract Minutes Map  Notice of Public Hearing
Workshop  X Regular Meeting  Special Meeting	Reference Table Other	e until:

### RESOLUTION FOR HEARING ON PROPOSED ASSESSMENT PROJECT NO. 15-02-ABCDEF 2016 ROE CREST DRIVE IMPROVEMENT PROJECT

WHEREAS, by a resolution passed by the City Council on May 16, 2016, the City Clerk and the City Engineer, were directed to prepare a proposed assessment of the cost for the 2016 Roe Crest Drive Improvement Project, and

WHEREAS, the City Clerk has notified the Council that such proposed assessment has been completed and filed in his/her office for public inspection,

NOW, THEREFORE, BE IT RESOLVED BY THE CITY COUNCIL OF THE CITY OF NORTH MANKATO, MINNESOTA, that a hearing shall be held on the 6th day of June 2016 in the City Council Chambers of City Hall, 1001 Belgrade Avenue, North Mankato, Minnesota at 7:00 p.m., to pass upon such proposed assessment. All persons owning property affected by such improvement will be given an opportunity to be heard with reference to such assessment, and

BE IT FURTHER RESOLVED, that the City Clerk is hereby directed to cause a notice of the hearing on the proposed assessment to be published once in the official newspaper at least two weeks prior to the hearing, and shall state in the notice the total cost of the improvement. The City Clerk shall also cause mailed notice to be given to the owner of each parcel described in the assessment roll not less than two weeks prior to the hearing.

BE IT FURTHER RESOLVED, that the owner of any property so assessed may, at any time prior to the date specified in the assessment resolution and notices, pay the whole of the assessment on such property, with interest accrued to the date of payment, to the City Clerk, except that no interest shall be charged if the entire assessment is paid by the date specified in the assessment resolution and notices. An owner may at any time thereafter, pay to the City Clerk the entire amount of the assessment remaining unpaid, with interest accrued to December 31 of the year in which such payment is made. Such payment must be made before November 15 or interest will be charged through December 31 of the succeeding year.

Adopted by the City Council this 16th day of May 2016.

	Mayor	
Attest:		
	City Clerk	

### NOTICE OF HEARING ON PROPOSED ASSESSMENT

North Mankato, Minnesota, May 17, 2016

### TO WHOM IT MAY CONCERN:

Notice is hereby given that the North Mankato City Council will meet at 7:00 p.m. on June 6, 2016 in the City Council Chambers of City Hall, 1001 Belgrade Avenue, North Mankato, Minnesota to consider, and possibly adopt, the proposed assessment for the 2016 Roe Crest Drive Improvement Project, No. 15-02-ABCDEF. The properties being assessed are those properties located adjacent to Roe Crest Drive between Marie Lane and Lee Boulevard in North Mankato, Minnesota.

Adoption by the Council of the proposed assessment may occur at the hearing. The area proposed to be assessed includes the properties abutting or otherwise benefiting from the improvements.

Such assessment is proposed to be payable in equal annual installments extending over a period of 15 years, the first of the installments to be payable on or before the first Monday in January 2017, and will bear interest rate of two percent (2%) greater than the average coupon interest rate of the bonds that will be issued for this project, from December 16, 2016. To the first installment shall be added interest on the entire assessment from December 16, 2016 until December 31, 2016. To each subsequent installment when due shall be added interest for one year on all unpaid installments.

Property owners being assessed may at any time prior to certification of the assessment to the county auditor, pay all or a portion of the assessment on such property, with interest accrued to the date of payment, to the City Clerk. No interest shall be charged if the entire assessment is paid by November 15. You may at any time thereafter, pay to the City Clerk all or a portion of the amount of the assessment remaining unpaid, with interest accrued to December 31 of the year in which such payment is made. Such payment must be made before November 15 or interest will be charged through December 31 of the succeeding year. If you decide not to prepay the assessment before the date given above the rate of interest that will apply is two percent (2%) greater than the average coupon interest rate of the bonds that will be issued for this project.

The proposed assessment roll is on file for public inspection at the City Clerk's office. The total amount of the proposed assessment is \$224.000. Written or oral objections will be considered at the meeting. No appeal to district court may be taken as to the amount of an assessment unless a written objection signed by the affected property owner is filed with the City Clerk prior to the assessment hearing or presented to the presiding officer at the hearing. The Council may upon such notice consider any objection to the amount of a proposed individual assessment at an adjourned meeting upon such further notice to the affected property owners as it deems advisable.

An owner may appeal an assessment to district court pursuant to Minn. Stat. § 429.081 by serving notice of the appeal upon the Mayor or Clerk of the City within 30 days after the adoption of the assessment and filing such notice with the district court within ten days after service upon the Mayor or Clerk.

# CITY OF NORTH MANKATO REQUEST FOR COUNCIL ACTION



Agenda Item: #9C	Department: City Engineer	Council Meeting Date: 05/16/16				
TITLE OF ISSUE: Receive Update on Proposed Modifications and Schedule to the Muncipal Building Entrance and Parking Lot.						
BACKGROUND AND SUPPLEMENT	AL INFORMATION: Please	If additional space is required, attach a separate sheet				
REQUESTED COUNCIL ACTION: A Entrance and Parking Lot.	pprove Updated Modification	s and Schedule to the Municipal Building				
For Clerk's Use:	SUPPOR	TING DOCUMENTS ATTACHED				
Motion By:	Resolution Ordin	nance Contract Minutes Map				
Vote Record: Aye Nay	Other (cresifi)	Mama and Cost Estimate				
Norland Freyberg	Other (specify)	Memo and Cost Estimate				
Spears Steiner						
Dehen						
Workshop	Re	fer to:				
X Regular Meeting	Ta	ble until:				
Special Meeting		ner:				



### BOLTON & MENK, INC.

### **Consulting Engineers & Surveyors**

1960 Premier Drive • Mankato, MN 56001-5900 Phone (507) 625-4171 • Fax (507) 625-4177 www.bolton-menk.com

#### MEMORANDUM

Date: May 12, 2016

To: Mayor Dehen and City Council Members

From: Daniel R. Sarff, P.E., City Engineer

CC: John Harrenstein, City Administrator

Brad Swanson, Public Works Director

Michael Fischer, City Planner

Subject: City Hall Building Entrance/Parking Lot Modifications

Attached is an updated layout for the city hall parking lot and a rendering of the front of the building showing the proposed entrance modifications and landscaping. As previously discussed, the proposed layout moves the parking lot back approximately 50' from the building entrance and raises the lot so that the ramp can be completely removed and yet maintain accessibility to the building. The existing ramp is in very poor condition and continues to be a source of regular maintenance an annual expenditures. The proposed parking lot layout increases the number of parking stalls from 43 to 49, including the replacement of the two existing handicap stall. The area between the building and the parking lot would be filled so that drainage would run away from the building. The entrance walk would be 16 feet wide and would be constructed using exposed aggregate with two contrasting colors, and lighted bollards along the edges of the walkway. Limestone block retaining walls and planters as well as other ground level landscaping would be constructed adjacent to the building to accommodate the grade changes required and to enhance the aesthetics of the building. A small semi-circular plaza area is proposed directly in front of the building entrance and the raised planters along the perimeter of the plaza would provide a place to sit. It anticipated that the existing street lights would be salvaged and relocated as required to accommodate the new parking and entrance layout.

Perhaps the most dramatic enhancement to the building would the new entrance system that is proposed. The entrance system would be constructed by relocating the existing storefront door and window systems that were installed in 2015. The relocated entrance system would be further enhanced by constructing bowstring truss systems and roof decking to create a curved roof system. The new entrance modifications would also include the installation of new windows above the entrance doors, new interior lighting in the vaulted areas of the entrance, and patching and repairing finishes where needed. The existing walls and floor system are proposed to be left in place and used to support new loads, if confirmed acceptable by structural. Miscellaneous finishes will be applied/patched to cover areas disturbed by demolition or construction.


The estimated cost for the project, if all work was contracted out would be approximately \$426,000. This cost could be reduced to approximately \$280,000 if the grading work, most of the concrete work and the construction of the retaining walls and planters are constructed by Public Works staff. With the available \$143,000 in CDBG funding, the estimated City cost would be \$283,000 if all work was contracted out and \$137,000 if most of the work was done by Public Works staff. An itemization of the estimated project cost under each scenario is shown on the attached breakdown.

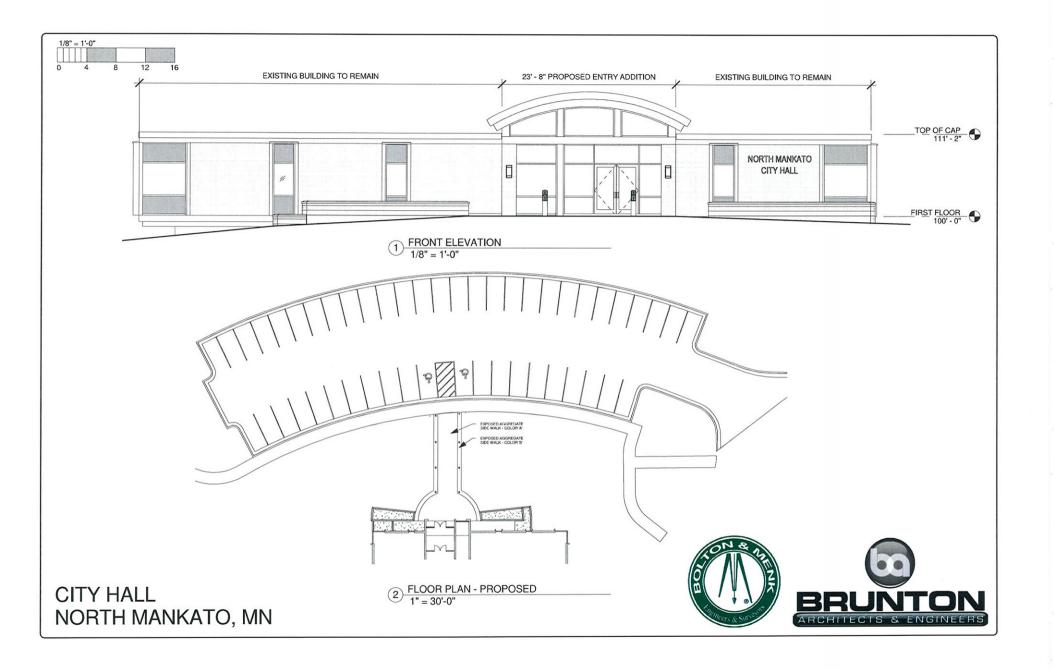
Memorandum – City Hall Building Entrance/Parking Lot Modifications May 12, 2016 Page 2

The following is an updated schedule for the project:

May 16 Council Meeting – Update with More Detail and Graphics and Authorization to Proceed June 20 Council Meeting – Review Final Plans with Council July 5 – Award Bids for Contract Work; Start Work by Public Works Staff End of September – Construction Completed

I will be available at the May 16 Council Meeting to provide more details and answer any questions.





## PRELIMINARY COST ESTIMATE MUNICIPAL BUILDING PARKING LOT CITY OF NORTH MANKATO

				CONTR	ACTED	PUBLIC WORKS STAFF	
ITEM	1,000,000	APPROX.	1	UNIT		UNIT	
NO.	ITEM	QUANT.	UNIT	PRICE	AMOUNT	PRICE	AMOUNT
	LOT IMPROVEMENTS	1					
11	REMOVE CONCRETE CURB AND GUTTER	750	LIN FT	\$2.50	\$1,875.00	\$0.00	\$0.00
2	REMOVE CONCRETE VARIABLE THICKNESS	4000	SQ FT	\$2.50	\$10,000.00	\$0.00	\$0.00
3	REMOVE BITUMINOUS VARIABLE THICKNESS	1850	SQ YD	\$4.00	\$7,400.00	\$0.00	\$0.00
4	REMOVE RAMP	11	LUMP SUM	\$15,000.00	\$15,000.00	\$7,500.00	\$7,500.00
5	CLEAR AND GRUB TREE	1	EACH	\$500.00	\$500.00	\$0.00	\$0.00
6	COMMON EXCAVATION	200	CU YD (EV)	\$10.00	\$2,000.00	\$0.00	\$0.00
7	COMMON BORROW	1500	CU YD (CV)	\$15.00	\$22,500.00	\$0.00	\$0.00
8	SELECT GRANULAR BORROW	1000	CU YD (CV)	\$20.00	\$20,000.00	\$9.50	\$9,500.00
9	AGGREGATE BASE, CLASS 6	750	CU YD (CV)	\$30.00	\$22,500.00	\$10.50	\$7,875.00
10	CONCRETE CURB AND GUTTER, DES B618	780	LIN FT	\$15.00	\$11,700.00	\$15.00	\$11,700.00
11	TRUNCATED DOMES FOR PEDESTRIAN RAMPS	40	SQ FT	\$60.00	\$2,400.00	\$25.00	\$1,000.00
12	5" CONCRETE WALK	2350	SQ FT	\$6.00	\$14,100.00	\$2.60	\$6,110.00
13	CONNECT TO EXIST STORM PIPE OR MH	1	LUMP SUM	\$150.00	\$150.00	\$0.00	\$0.00
14	CONST 4020-48 DRAINAGE STRUCTURE	12	LINFT	\$285.00	\$3,420.00	\$125.00	\$1,500.00
15	CONST TYPE "G" DRAINAGE STRUCTURE	6	LINFT	\$275.00	\$1,650.00	\$125.00	\$750.00
16	4" PERFORATED PVC SDR-35 UNDERDRAIN	300	LINFT	\$8.00	\$2,400.00	\$3.50	\$1,050.00
17	12" STORM SEWER	100	LIN FT	\$22.00	\$2,200.00	\$10.00	\$1,000.00
18	STORM SEWER CASTINGS	3	EACH	\$500.00	\$1,500.00	\$350.00	\$1,050.00
19	2.5" BITUMINOUS NON-WEARING COURSE (SPNWB230B		SQ YD	\$8.00	\$16,000.00	\$8.00	\$16,000.00
20	1.5" BITUMINOUS WEARING COURSE (SPWEB240B)	2000	SQ YD	\$6.00	\$12,000.00	\$6.00	\$12,000.00
21	PARKING LOT STRIPING (2 APPLICATIONS)	1	LUMP SUM	\$500.00	\$500.00	\$250.00	\$250.00
22	EROSION CONTROL	1	LUMP SUM	\$500.00	\$500.00	\$500.00	\$500.00
23	SILT FENCE - MACHINE SLICED	400	LIN FT	\$2.50	\$1,000.00	\$1.25	\$500.00
24	INLET PROTECTION - PERFORATED WALL	2	EACH	\$150.00	\$300.00	\$50.00	\$100.00
25	INLET PROTECTION - FILTER AGGREGATE	11	EACH	\$30.00	\$30.00	\$0.00	\$0.00
				SUBTOTAL:	\$171,625.00		\$78,385.00
				FINGENCIES:	\$17,162.50		\$7,838.50
	ESTIMATED CONSTRUCTION COS	ST, PARKI	NG LOT IMPE	ROVEMENTS:	\$188,787.50		\$86,223.50
LANDSCA	PING IMPROVEMENTS						
1	EXPOSED AGGREGATE SIDEWALK - COLOR 'A'	800	SQ FT	\$12.00	\$9,600.00	\$2.50	\$2,000.00
2	EXPOSED AGGREGATE SIDEWALK - COLOR 'B'	355	SQ FT	\$12.00	\$4,260.00	\$3.00	\$1,065.00
3	LIMESTONE VENEER RETAINING WALL/SEATWALL	350	SQ FT	\$75.00	\$26,250.00	\$26.00	\$9,100.00
4	LIMESTONEPLANTER EDGE	150	SQ FT	\$18.00	\$2,700.00	\$7.00	\$1,050.00
5	PLANTING SOIL	35	CU YD	\$65.00	\$2,275.00	\$0.00	\$0.00
6	MULCH	7	CU YD	\$75.00	\$525.00	\$30.00	\$210.00
7	SOD & SEED	1	LUMP SUM	\$1,500.00	\$1,500.00	\$500.00	\$500.00
88	ORNAMENTAL TREE	2	EACH	\$600.00	\$1,200.00	\$400.00	\$800.00
9	SHRUB	24	EACH	\$80.00	\$1,920.00	\$45.00	\$1,080.00
10	PERENNIAL	24	EACH	\$20.00	\$480.00	\$8.50	\$204.00
11	FURNISH & INSTALL LIGHTED BOLLARD	8	EACH	\$1,600.00	\$12,800.00	\$1,200.00	\$9,600.00
12	STREET LIGHTING SYSTEM	8	LIGHTS	\$4,000.00	\$32,000.00	\$1,500.00	\$12,000.00
13	SPRINKLER SYSTEM	1	LUMP SUM	\$15,000.00	\$15,000.00	\$15,000.00	\$15,000.00
				SUBTOTAL:	\$110,510.00		\$52,609.00
			CONT	FINGENCIES:	\$16,576.50		\$7,891.3
	ESTIMATED CONSTRUCTION COS	T, LANDS	CAPING IMPE	ROVEMENTS:	\$127,086.50		\$60,500.3
	IMPROVEMENTS			<u></u>			
1	BUILDING ENTRANCE IMPROVEMENTS	1	LUMP SUM	\$65,000.00	\$65,000.00	\$65,000.00	\$65,000.00
~				SUBTOTAL:	\$65,000.00	7,	\$65,000.0
		***************************************	CONT	INGENCIES:	\$9,750.00		\$9,750.00
	FOTHATED CONCTOUCTION COO	T. LANDS			\$74,750.00		\$74,750.0
	ESTIMATED CONSTRUCTION COS	, •			Ţ,. <del></del>		7. 71.0010
TOTAL PR	ESTIMATED CONSTRUCTION COS						
TOTAL PRO	OJECT	ONSTRIC	TION & CONT	TINGENCIES:	\$300 634 00	1	\$221 A72 D
TOTAL PRO	OJECT		TION & CONT		\$390,624.00		
TOTAL PRO	OJECT C	ENGIN	EERING/ARC	HITECTURE:	\$58,500.00		\$58,500.0
TOTAL PRO	OJECT C	ENGIN	EERING/ARC	HITECTURE: DJECT COST	\$58,500.00 \$449,124.00		\$221,473.8 \$58,500.0 \$279,973.8
OTAL PRO	OJECT Co	ENGIN FOTAL ES	EERING/ARC TIMATED PRO CD	HITECTURE:	\$58,500.00		\$58,500

# CITY OF NORTH MANKATO REQUEST FOR COUNCIL ACTION



Agenda Item: #9D	Department: City Engineer	Council Meeting Date: 05/16/16			
TITLE OF ISSUE: Receive Draft Sidewalk Maintenance and Installation Policy.					
BACKGROUND AND SUPPLEMENT	'AL INFORMATION: Please	review memo			
DACKGROUND AND SUIT LEMENT	AL INFORMATION, I lease	review memo.			
		If additional space is required, attach a separate sheet			
REQUESTED COUNCIL ACTION: R	eceive Draft Sidewalk Mainte				
For Clerk's Use:	SUPPOR	TING DOCUMENTS ATTACHED			
Motion By:	Resolution Ordin	nance Contract Minutes Map			
Second By:					
Vote Record: Aye Nay Norland	Other (specify)	Memo and Policy			
Freyberg					
Spears Steiner					
Dehen					
Workshop	Re	fer to:			
X Regular Meeting	Ta	ble until:			
Special Meeting	Ot	her:			
operati Meeting					

### Sidewalk Installation & Maintenance Policy

### **Section 1: INTRODUCTION**

(1.1) In 2016, the City of North Mankato has approximately 56 miles of public sidewalks which vary in size, age and quality of condition. Some sidewalks lack connectivity and unmaintained sidewalks create unreasonable hazards for pedestrians. This policy, in addition to existing provisions in the city code and plans adopted by the city of North Mankato outline the installation, replacement, and maintenance policy for public sidewalks in the City.

### Section 2: SIDEWALK REPAIR AND REPLACMENT POLICY

- (2.1) As stated in City Code Section 90.026, it is the responsibility of the owner of private property which abuts any sidewalk on public property to maintain such sidewalk in a safe condition. This includes the timely removal of snow and ice as well as the physical condition of the sidewalk. In most cases, the poor conditions of sidewalks are brought to the attention of the City by citizen complaints. Not every inequality or irregularity in the surface of a public sidewalk rises to the level of a defect. To maintain consistency in the process of determining whether a particular sidewalk is in need a replacement or repair, the Sidewalk Inspection Form (Attachment A) will be used to determine if existing sidewalk must be replaced.
- (2.2) If a sidewalk is identified either by complaint or by City Staff to have a condition(s) requiring maintenance or replacement, the City will send a letter by certified mail to the property owner recognized by Nicollet County, that it is necessary to either repair or replace the sidewalk. The property owner will be given sixty (60) days from the date of the letter to make the necessary improvements. The City will pay 40% of the cost to make the necessary improvements and the property owner will pay 60%. If after sixty (60) days the necessary improvements have not been made, the City Council will hold a public hearing regarding the proposed improvement and take action on whether or not the City will complete the improvements and bill the costs of the improvement to the property owner.

### Section 3: SIDEWALKS IN NEW SUBDIVISIONS

(3.1) In all new residential subdivisions the installation of a sidewalk is required on at least 1 side of any new residential street in accordance with the specifications listed City Code provision 155.46 (O). The cost of the sidewalk will be the responsibility of the developer or property owner. The location of the sidewalk will be approved by the City Council by resolution approving plans and specifications and ordering advertisement by bids.

### Section 4: SIDEWALKS IN STREET RECONSTRUCTION PROJECTS

(4.1) As part of any full street and utility reconstruction project, existing sidewalks will be replaced with the size and location determined by the City Council by resolution approving plans

and specifications and ordering advertisements for bids. If no sidewalk(s) existed prior to street reconstruction, reference will be made to the Future Sidewalk System Development Map (Attachment B) in determining whether or not sidewalk will be installed. All associated costs will be assessed according to the City of North Mankato's Assessment Policy.

### Section 5: SIDEWALK SYSTEM GAPS

(5.1) As shown on Future Sidewalk System Development Map (Attachment B), there are "gaps" in the current sidewalk system and the addition of sidewalk segments will provide connectivity. To address these gaps, the City Council may order the installation of sidewalks to provide connectivity and improve the overall sidewalk system during as part of a reconstruction project or install the system to resolve connectivity as funds become available.

### Section 6: SIDEWALK DAMAGE CAUSED BY TREE ROOTS

(6.1) When it has been determined the roots of a tree in the public right of way have caused repairable damage to a sidewalk, should the City Forester determine that the tree is healthy, the tree will not be removed because of root damage to an adjacent sidewalk. It shall be the responsibility of the adjacent homeowner or contractor to remove the roots which caused the damage as part of the sidewalk replacement. Should the tree expire or become unsafe as part of this effort, the City will remove the tree.

### **Section 7: GUIDING PLANS AND POLICIES**

(7.1) Decisions related to sidewalk installation or maintenance shall be based on this policy and the following plans, policies and City Code regulations:

### A. Complete Streets

The North Mankato City Council Adopted a Complete Streets Policy directing the examination of accommodations for pedestrian and bicycle travel in the preliminary design stage when existing streets are to be reconstructed or new streets are constructed. Pedestrian accommodations may include sidewalks or off street multi-use trails.

### B. Safe Routes to Schools

The North Mankato City Adopted a Safe Routes to School Plan for the elementary schools located in the City, including Dakota Meadows Middle School. The Plan includes an action plan for each school to address barriers and concerns for walking and biking to school.

### C. Comprehensive Plan

Within the Comprehensive Plan, sidewalks and/or trails are recommended to be adjacent to all Minor Arterial, Major Collector and Minor Arterial roadways. Along Minor Arterial and Major Collector roadways, 8-foot wide bituminous or concrete trail and/or a 6-foot wide concrete sidewalk is recommended on either side of the roadway. Along Minor Collector roadways, 6-foot concrete sidewalk is recommended on at least one side of the roadway while sidewalk location on both sides of the roadway is preferred.

### D. Subdivision Regulations

According to the City Code Subdivision Regulations, within all new residential subdivisions, the installation of a sidewalk at least six feet wide is required on at least one side of any new residential street. Wherever feasible, sidewalks will be installed in existing residential subdivisions as circumstances permit.

## E. City Code Provisions Related to Sidewalks See Attachment C.

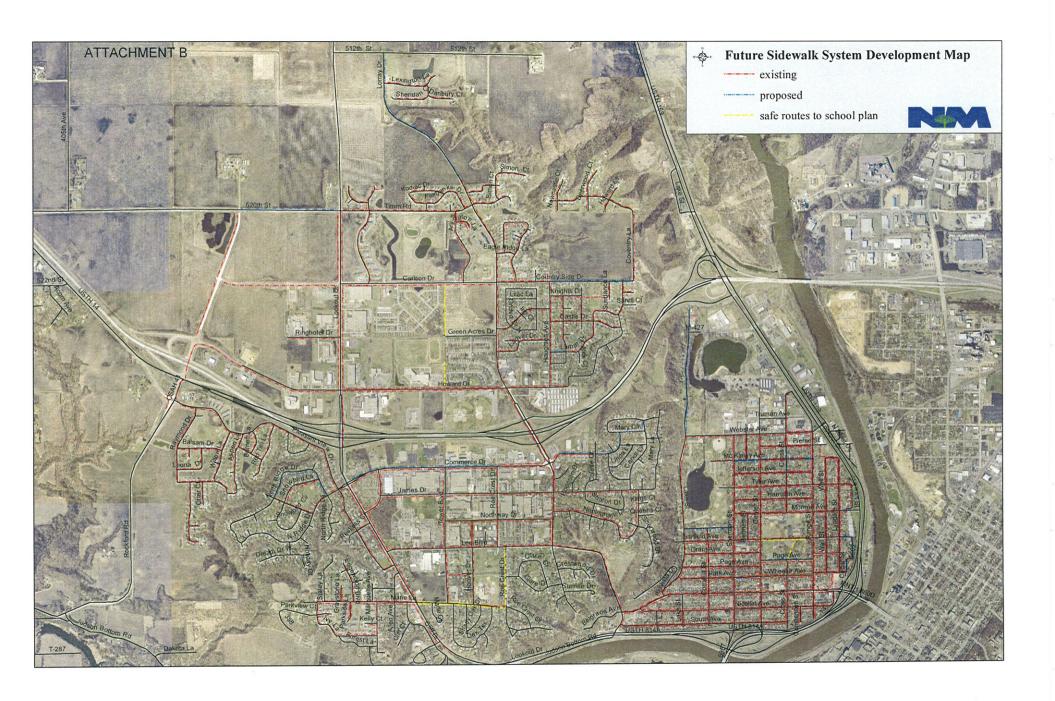
F. Other relevant policies and plans adopted by the City Council

## ATTACHMENT A

## SIDEWALK INSPECTION FORM CITY OF NORTH MANKATO



DATE: LOCATION/ ADDRESS OF DEFECT:	DATE DASSED INSPEC			
PROPERTY OWNER ADDRESS: INSPECTOR:	DATE PASSED INSPEC	TION:		
TYPE 1	ر TYPE 2	TYPE 3		
SIDEWALK  IS DISPLACED 1" or more INCH OR MORE VERTICALLY AT ANY POINT IN THE PANEL  1" or more	SIDEWALK SIDEWALK IS RAISED MORE THAN 4 INCHES FROM THE NORMAL LINE OF GRADE	SIDEWALK  IS DEPRESSED MORE THAN 4 INCHES FROM THE NORMAL LINE OF GRADE PONDS WATER COLLECTS DEBRIS		
1/2" OR MORE	4" OR MORE	4" OR MORE		
TYPE 4  SIDEWALK  IS CRACKED INTO 4 OR MORE PIECES  IS MISSING A PIECE EQUAL TO OR EXCEEDING 15 SQUARE INCHES  IS MISSING A FULL DEPTH PIECE OF ANY SIZE	TYPE 5  SIDEWALK  IS MISSING 3 PIECES OR LESS WITH EACH PIECE BEING LESS THAN 15 SQUARE INCHES, BUT GREATER THAN 4 SQUARE INCHES	TYPE 6  SIDEWALK  IS SPALLED 75% OR MORE OVER SURFACE  HAS SPALLED AREA DEEPER THAN 1/2 INCH  HAS LOOSE OR DETERIORATING DAMAGE OVER THE MAJORITY OF THE SURFACE  DOES NOT DRAIN PROPERLY		
TYPE 7  MINOR SURFACE DAMAGE  • SIDEWALK IS SPALLED BETWEEN 50%-75% OVER SURFACE  • MAJORITY OF THE PANEL DEEMED STRUCTURALLY SOUND WITHOUT DRAINAGE ISSUES	TYPE 8  SIDEWALK  HAS SEPARATION EQUAL TO OR EXCEEDING 1/2 INCH AT ANY POINT IN THE PANEL  HAS MORE THAN ONE SEPARATION HAS ELEVATION OR DRAINAGE ISSUES  HAS SHIFTED MORE THAN 2 INCHES  6 GREATER THAN 2 INC			
WIDTH OF SIDEWALK: FEET APPROX. SQ. FT. OF SIDEWALK TO BE REPLACED:  NOTES:				



## ATTACHMENT C Sidewalk Installation & Maintenance Policy

### 90.026 SIDEWALK MAINTENANCE

It is the responsibility of the owner of private property which abuts any sidewalk on public property to maintain such sidewalk in a safe condition. Any construction shall conform to the requirements of this section. In the event that the property owner fails to conform to this requirement, then the city may take steps to perform the maintenance requirements and to assess the property owner in accordance with the provisions of this chapter.

### 90.125 RESPONSIBILITY OF OWNER AND OCCUPANT

The owner and occupant of private property abutting a public sidewalk shall remove accumulated snow from such sidewalk within 48 hours after it stops snowing. Furthermore, such owner and occupant are responsible for either removing ice from such public sidewalk or depositing within 48 hours of accumulation of the ice or snow enough sand and/or salt on the icy sidewalk to provide reasonable safety for the public.

### 90.126 FAILURE TO MAINTAIN

If the property owner or occupant fails to remove the ice or snow from a sidewalk as required by this section, the city may, without notice to the owner or occupant, remove the snow or ice from the public sidewalks, keeping an accurate account of the cost. The cost shall be assessed to the adjacent property in conformance with the provisions of this chapter.

### 155.46 STREETS, ALLEYS AND SIDEWALKS

- (O) Within all new residential subdivisions, the installation of a sidewalk is required on at least 1 side of any new residential street. The specifications for sidewalks are as follows:
  - (1) Minimum sidewalk width is 5 feet.
  - (2) Minimum sidewalk depth is 5 inches.
  - (3) Minimum Class 5 aggregate base of 6 inches.
- (P) Sidewalks will be installed in existing residential subdivisions as identified in the Future Sidewalk System Development Map (Attachment A).





Two Cities Working Together



### PROCLAMATION



WHEREAS, biking to work, school, the store, the park, the countryside or around the neighborhood provides many benefits including better health and fitness, reduced health and transportation costs and a cleaner environment; and

WHEREAS, May is bike month in Minnesota and the United States of America; and the cities of Mankato and North Mankato join in recognition; and

WHEREAS, Greater Mankato Bike and Walk Advocates are organizing rides and events to celebrate Bike Week and encouraging residents to ride their bikes during Bike Week and throughout the year;

NOW. THEREFORE. We, Eric Anderson, Mayor of Mankato, and Mark Dehen, Mayor of North Mankato, do hereby proclaim May 2016 as

### MANKATO AND NORTH MANKATO BIKE MONTH

in Mankato and North Mankato, Minnesota.

IN WITNESS WHEREOF, we have hereunto signed our names and caused the seals of the cities of Mankato and North Mankato to be affixed this 1st day of

> Mark Dehen, Mayor City of North Mankato

May 2016.

Eric Anderson, Mayor

City of Mankato

City of Mankato 10 Civic Center Plaza Post Office Box 3368 Mankato, MN 56002-3368 (507) 387-8600

City of North Mankato 1001 Belgrade Avenue Post Office Box 2055 North Mankato, MN 56002-2055 (507) 625-4141