Pursuant to due call and notice thereof, a regular meeting of the North Mankato City Council was held in the Municipal Building Council Chambers on May 16, 2016. Mayor Dehen called the meeting to order at 7:00 p.m. asking that everyone join in the Pledge of Allegiance. The following were present for roll call: Mayor Dehen, Council Members Norland, Freyberg, Spears and Steiner, City Administrator Harrenstein, Attorney Kennedy, City Planner Fischer, Public Works Director Swanson and City Clerk Van Genderen.

Approval of Agenda

Council Member Norland moved, seconded by Council Member Steiner, to approve the agenda as presented. Vote on the motion: Norland, Freyberg, Spears, Steiner and Dehen aye; no nays. Motion carried.

Approval of Minutes

Council Member Steiner moved, seconded by Council Member Norland to approve the minutes of the Council meeting of May 2, 2016. Vote on the motion: Norland, Freyberg, Spears, Steiner and Dehen aye; no nays. Motion carried.

Consent Agenda

Council Member Norland moved, seconded by Council Member Freyberg, to approve the Consent Agenda which included:

- A. Bills and Appropriations.
- B. Res. No. 43-16 Approving Donations/Contributions/Grants.
- C. Approved Audio and Large Group Permit for the Associated Finishing Company on July 29, 2016 from 2 pm to 10pm with audio from 4 pm to 6 pm at Spring Lake Park Shelter #1.
- D. Approved Application for Temporary Alcohol Permit for Minnesota Bicycle Festivals on June 18, 2016 on the Northeast Corner of Lee Boulevard and Lookout Drive.

Vote on the motion: Norland, Freyberg, Spears, Steiner and Dehen aye; no nays. Motion carried. Mayor Dehen thanked all those who donated to the library, the Spring Lake Swim Facility family pass donations and Spring Lake Park.

Public Comments

Tom Hagen, 927 Lake Street, appeared before Council and stated a sound testing date with Chief Boyer was set for May 26, 2016.

Barb Church, 102 Wheeler Avenue, appeared before Council and indicated if staff is used for the renovation of the municipal building parking lot an estimate for their labor cost should be provided. Ms. Church requested an update on the Zero Waste Project.

Phil Henry, 1300 Noretta Drive, appeared before Council and stated he believed debt was high enough and the City should just repair the ramp because it should be cheaper.

Business Items

Res. No. 44-16 Declaring Cost to be Assessed and Ordering Preparation of Proposed Assessment Project No. 15-02ABCDEF 2016 Roe Crest Drive Improvement Project. City Engineer Dan Sarff reported construction bids were opened on May 5, 2016 and the low bidder for the project is Holtmeier Construction, Inc. from Mankato, Minnesota. City Engineer Sarff indicated the bid would not be awarded at this meeting but the assessments would be set. He stated a flat rate

assessment cap of \$8,000 for each property was recommended for a total assessment of \$224,000. Council Member Freyberg moved, seconded by Council Member Steiner to adopt Res. No. 44-16 Declaring Cost to be Assessed and Ordering Preparation of Proposed Assessment Project No. 15-02ABCDEF 2016 Roe Crest Drive Improvement Project. Vote on the motion: Norland, Freyberg, Steiner and Dehen aye; Spears nay. Motion carried.

Res. No. 45-16 Setting Hearing on Proposed Assessment Project No. 15-02ABCDEF 2016 Roe Crest Drive Improvement Project. City Engineer Dan Sarff reported a notice was prepared for publication in the paper and letters would be sent to property owners concerning a Public Hearing for Project No. 15-02ABCDEF 2016 Roe Crest Drive Improvement Project. City Engineer Sarff recommended setting the Public Hearing for 7 p.m. on June 6, 2016. Council Member Steiner moved, seconded by Council Member Norland to adopt Res. No. 45-16 Setting Hearing on Proposed Assessment, Project No. 15-02ABCDEF 2016 Roe Crest Drive Improvement Project. Vote on the motion: Norland, Freyberg, Steiner and Dehen aye; Spears nay. Motion carried.

Receive Update on Proposed Modifications and Schedule to the Municipal Building Entrance and Parking Lot. City Engineer Sarff reviewed the proposed plans presented in the packet which included moving the parking lot back approximately 50' from the building entrance and raising the lot so the ramp can be completely removed and yet maintain accessibility to the building. The proposed remodel included aesthetic enhancements to the front of the building. City Engineer Sarff reported the new doors and materials installed in 2015 would be reused. City Engineer Sarff indicated the estimated cost for the project, if all the work was contracted, would be approximately \$426,000. If the City uses Public Works staff the estimated cost would be \$283,000. Administrator Harrenstein reported the proposed work would maintain accessibility and decrease liability due to the faulty mechanics of the ramp. He indicated use of the Public Works staff would delay other projects as staff would need to prioritize planned projects. The use of Public Works staff and CDBG funds would allow completion of the project without the issuance of additional debt. If Council is not comfortable using staff a bond could be issued to complete the work. Council Members Norland, Freyberg, Steiner and Mayor Dehen recommended the use of staff to complete the project. Council Member Spears requested an accounting of staff costs. Mayor Dehen requested information on if plans were made to enhance the City's ability to accommodate community use. Public Works Director Swanson reported conduit would be in place. Attorney Kennedy requested clarification on accessibility during the construction. Administrator Harrenstein reported a mobile workstation would be established so the utility billing clerk could provide services to those that cannot climb the stairs. City Engineer Sarff stated plans would be completed by June 20, 2016 for Council review with construction beginning in July.

Receive Draft Sidewalk Maintenance and Installation Policy. Administrator Harrenstein reported a draft Sidewalk Maintenance and Installation Policy was included in the packet and the policy is the result of past deliberations regarding installation of sidewalks on Cliff Court and Roe Crest Drive as part of proposed street reconstruction projects. He stated the policy creates a sidewalk inspection form to be used to determine if existing sidewalk must be replaced. The policy outlines the percentage of cost to be shared between the City (60%) and citizen (40%). The policy also creates a "Future Sidewalk System Development Map" that incorporates the recommendations of the Comprehensive Land Use Plan and the Safe Routes to School Plan into the future sidewalk system. City Administrator Harrenstein reported residents are invited to view the sidewalk plan at City Hall between May and July. Two Public Hearings will occur in June and Council can recommend amendments to the plan in July and staff proposes adopting the plan in July or August.

City Administrator and Staff Comments

Public Works Director Swanson reported staff is working toward operation of the Zero Waste initiative but there is not a set date.

Mayor and Council Comments

Council Member Norland reported she attended the Community Education and Recreation meeting and there was discussion about turning a portion of the Lincoln Community Center into a wellness and recreation center.

Mayor Dehen reported the City Council completed Administrator Harrenstein's review and commended him for the work completed in 2015 and gave him an annual salary increase of 4%. Council Member Spears indicated the information that was read was not the letter he approved. Mayor Dehen agreed he was reading a summary.

Mayor Dehen read a Proclamation into record:

Proclamation

WHEREAS, biking to work, school, the store, the park, the countryside or around the neighborhood provides many benefits including better health and fitness, reduced health and transportation costs and a cleaner environment; and

WHEREAS, May is bike month in Minnesota and the United States of America; and the cities of Mankato and North Mankato join in recognition; and

WHEREAS, Greater Mankato Bike and Walk Advocates are organizing rides and events to celebrate Bike Week and encouraging residents to ride their bikes during Bike Week and throughout the year;

NOW, THEREFORE, We, Eric Anderson, Mayor of Mankato, and Mark Dehen, Mayor of North Mankato, do hereby proclaim May 2016 as

MANKATO AND NORTH MANKATO BIKE MONTH

In Mankato and North Mankato, Minnesota.

IN WITNESS WHEREOF, we have hereunto signed our names and caused the seals of the cities of Mankato and North Mankato to be affixed this 1st day of May 2016.

Public Comments

Phil Henry, 1300 Noretta Drive, appeared before Council and requested information on a claim from DH Athletics, LLC. He requested the claims list have descriptors again.

There being no further business, on a motion by Council Member Norland, seconded by Council Member Steiner, the meeting adjourned at 7:44 p.m.

COUNCIL	MINUTES	May 16.	2016
---------	----------------	---------	------

	Mayor	
City Clerk		

CITY OF NORTH MANKATO REQUEST FOR COUNCIL ACTION



Agenda Item: #7	Department: City Engineer	Council Meeting Date: 06/06/16
TITLE OF ISSUE: Public Hearing, 7 pm No. 15-02ABCDEF.	n-Proposed Assessment for 20	16 Roe Crest Drive Improvement Project
BACKGROUND AND SUPPLEMENTA concerning the proposed assessments for		
REQUESTED COUNCIL ACTION: Ac	tion on this item is Business It	If additional space is required, attach a separate sheet em #11C.
For Clerk's Use: Motion By: Second By: Vote Record: Aye Freyberg Spears Steiner Norland Dehen	Resolution Ordina Other (specify)	ING DOCUMENTS ATTACHED nce Contract Minutes Map Notice of Public Hearing, Affidavit of er sent to Residents of Roe Crest Drive
Workshop X Regular Meeting Special Meeting	Refe	e until:

NOTICE OF HEARING ON PROPOSED ASSESSMENT

North Mankato, Minnesota, May 17, 2016

TO WHOM IT MAY CONCERN:

Notice is hereby given that the North Mankato City Council will meet at 7:00 p.m. on June 6, 2016 in the City Council Chambers of City Hall, 1001 Belgrade Avenue, North Mankato, Minnesota to consider, and possibly adopt, the proposed assessment for the 2016 Roe Crest Drive Improvement Project, No. 15-02-ABCDEF. The properties being assessed are those properties located adjacent to Roe Crest Drive between Marie Lane and Lee Boulevard in North Mankato, Minnesota.

Adoption by the Council of the proposed assessment may occur at the hearing. The area proposed to be assessed includes the properties abutting or otherwise benefiting from the improvements.

Such assessment is proposed to be payable in equal annual installments extending over a period of 15 years, the first of the installments to be payable on or before the first Monday in January 2017, and will bear interest rate of two percent (2%) greater than the average coupon interest rate of the bonds that will be issued for this project, from December 16, 2016. To the first installment shall be added interest on the entire assessment from December 16, 2016 until December 31, 2016. To each subsequent installment when due shall be added interest for one year on all unpaid installments.

Property owners being assessed may at any time prior to certification of the assessment to the county auditor, pay all or a portion of the assessment on such property, with interest accrued to the date of payment, to the City Clerk. No interest shall be charged if the entire assessment is paid by November 15. You may at any time thereafter, pay to the City Clerk all or a portion of the amount of the assessment remaining unpaid, with interest accrued to December 31 of the year in which such payment is made. Such payment must be made before November 15 or interest will be charged through December 31 of the succeeding year. If you decide not to prepay the assessment before the date given above the rate of interest that will apply is two percent (2%) greater than the average coupon interest rate of the bonds that will be issued for this project.

The proposed assessment roll is on file for public inspection at the City Clerk's office. The total amount of the proposed assessment is \$224.000. Written or oral objections will be considered at the meeting. No appeal to district court may be taken as to the amount of an assessment unless a written objection signed by the affected property owner is filed with the City Clerk prior to the assessment hearing or presented to the presiding officer at the hearing. The Council may upon such notice consider any objection to the amount of a proposed individual assessment at an adjourned meeting upon such further notice to the affected property owners as it deems advisable.

An owner may appeal an assessment to district court pursuant to Minn. Stat. § 429.081 by serving notice of the appeal upon the Mayor or Clerk of the City within 30 days after the adoption of the assessment and filing such notice with the district court within ten days after service upon the Mayor or Clerk.

May 19, 2016

NOTICE OF HEARING ON
PROPOSED ASSESSMENT
North Mankato, Minnesota,
May 17, 2016

TO WHOM IT MAY CONCERN:
Notice is hereby given that the
North Mankato City Council will
meet at 7:00 p.m. on June 6, 2016 in
the City Council Chambers of City
Hall, 1001 Belgrade Avenue, North
Mankato, Minnesota to consider,
and possibly adopt, the proposed
assessment for the 2016 Roe Crest
Drive Improvement Project, No.
15-02-ABCDEF. The properties
being assessed are those properties located adjacent to Roe Crest
Drive between Marie Lane and
Lee Boulevard in North Mankato,
Minnesota.
Adoption by the Council of the
proposed assessment may occur at
the hearing. The area proposed to
be assessed includes the properties abutting or otherwise benefiting from the improvements.
Such assessment is proposed to be
payable in equal annual installments extending over a period of
15 years, the first of the installments extending over a period of
15 years, the first of the installments to be payable on or before
the first Monday in January 2017,
and will bear interest rate of the
bonds that will be issued for this
project, from December 16, 2016. To
the first installment shall be
added interest on the entire
assessment from December 16, 2016. To
each subsequent installment when
due shall be added interest for one
year on all unpaid installments.
Property owners being assessed
may at any time prior to certification of the assessment to the county auditor, pay all or a portion of
the assessment is paid by
November 15. You may at any time
thereafter, pay to the City Clerk. No
interest shall be charged if the
entire assessment before the date
of payment, to the City Clerk all
or a portion of the amount of the
assessment remaining unpaid,
with interest accrued to December
31 of the year in which such payment is made. Such payment must
be made before November 15 or
interest will be charged through
December 31 of the succeeding
year. If you decide not to prepay
the assessment before the date
given above the rate of inter

amount of an assessment unless a written objection signed by the affected property owner is filed with the City Clerk prior to the assessment hearing or presented to the presiding officer at the hearing. The Council may upon such notice consider any objection to the amount of a proposed individual assessment at an adjourned meeting upon such further notice to the affected property owners as it deems advisable.

An owner may appeal an assess-

it deems advisable.
An owner may appeal an assessment to district court pursuant to Minn. Stat. B 429.081 by serving notice of the appeal upon the Mayor or Clerk of the City within 30 days after the adoption of the assessment and filing such notice with the district court within ten days after service upon the Mayor or Clerk.

Is April Van Genderen April Van Genderen, City Clerk

AFFIDAVIT OF PUBLICATION

State of Minnesota, County of Blue Earth

John T. Elchert, being duly sworn, on oath says that he is the publisher or authorized agent and employee of the publisher of the newspaper known as The Free Press and The Land, and has full knowledge of the facts which are stated below:

(A) The newspaper has complied with all of the requirements constituting qualification as a legal newspaper, as provided by Minnesota Statute 331.02, 331.06, and other applicable laws, as amended.

(B) The printed	Notice	
	was cut from the columns of	
	vas printed and published	
each week, for	Thursday the 194	i iirst
published on	Thursday , the	ay oi
printed and publis	thed on every Thursday	eaner to
and including	Thursday . the 19	day
of May	thed on every Thursday, the 19, 20, 16; and protection the lower case alphabet from	inted
below is a copy of t	the lower case alphabet from	A to
Z. both inclusive.	which is hereby acknowledg	ed as
	kind of type used in the com	
tion and publication		1
•	ocdefghijklmnopqrstuvwxyz	,
	: Ja TElle Publi	
	Publi	isher
Subscribed and sw	orn to before me on this	19
day of	May , 20 16.	
Systim 1	Moorlouse	
Notary Public		



«PROPERTY_OWNER_NAME» «PROPERTY_OWNER_ADDRESS» «CITY», «STATE» «ZIP»

Property Address: «HOUSE NO» «PROPERTY ADDRESS»

Parcel No.: «PARCEL NO»

RE: 2016 Roe Crest Drive Improvement Project

Project No. 15-02-ABCDEF City of North Mankato, Minnesota

Dear Property Owner:

This letter is official notice that the North Mankato City Council will meet at 7:00 p.m. on June 6, 2016 in the City Council Chambers of City Hall, 1001 Belgrade Avenue, North Mankato, Minnesota to consider, and possibly adopt, the proposed assessment for 2016 Roe Crest Drive Improvement Project.

The assessment on your property for this project is \$8,000.00. The proposed assessment roll is on file for public inspection at the City Clerk's office. The total amount of the proposed assessments for all property owners is \$224,000.

Adoption by the Council of the proposed assessment may occur at the hearing. The area proposed to be assessed includes the properties abutting or otherwise benefiting from the improvements.

Assessment Payment Options:

There are two options for paying the assessment amounts:

- 1) Prepay Entire Assessment Amount with No Interest: If the entire amount of the assessment is paid to the City Clerk by December 16, 2016 no interest will be charged and no further payments will be due. A final assessment notice will be mailed to you approximately 30 days prior to this date.
- 2) Spread Assessment Payments over 15 Years with Interest: If you choose not to pre-pay your entire assessment amount in full, the assessment amount will be spread out in equal annual installments over a period of 15 years. The interest rate will two percent (2%) greater than the average coupon interest rate of the bonds that will be issued for this project. The actual interest rate will be provided in the final assessment notice that will

be mailed to you approximately 30 days prior to the December 16, 2016 prepayment date. If you elect not to prepay the assessment, the City will submit the assessment amounts to Nicollet County Auditor, and the assessment payments will automatically be added to your property taxes, beginning in 2017. If you do not pre-pay your assessment in full by December 16, we will assume that you intend to spread your payments over 15 years and include those payments on your property taxes starting in 2017. In that case, no further action is required on your part.

3) Payment of Assessment Balance at a Future Date: If you choose to spread your payments over 15 years, you will still have the option to pay off all or a portion of the unpaid balance of the assessment in future years. In that case, you would be responsible to pay the principal amount plus the interest accrued though the end of the year in which the payment is made. By state statute, you would need to make the payment by November 15 of that year, or else you will also be responsible for the interest that would accrue for the following year.

Right to Appeal Your Assessment:

Written or oral objections will be considered at the assessment hearing on June 6, 2016. The Council may, upon such notice, consider any objection to the amount of a proposed individual assessment at an adjourned meeting upon such further notice to the affected property owners as it deems advisable.

In order for the appeal, by a property owner, as to the amount of the assessment to be taken to district court, a written objection signed by the affected property owner must be filed with the City Clerk prior to the assessment hearing or presented to the Mayor at the hearing.

An owner may appeal an assessment to district court pursuant to Minn. Stat. § 429.081 by serving notice of the appeal upon the Mayor or City Clerk of the city within 30 days after the adoption of the assessment and filing such notice with the district court within ten days after service upon the Mayor or City Clerk.

If you have any questions regarding the information provided in this notice please contact me at 625-4141.

Sincerely,

THE CITY OF NORTH MANKATO

April Van Genderen City Clerk

CITY OF NORTH MANKATO





Agenda Item: #8	Department: City Pl	anner	Council Meet	ing Date: 06	/06/16
TITLE OF ISSUE: Public Hearing, 7 p	m-Proposed Sidewa	lk Maintena	nce and Insta	llation Polic	у.
BACKGROUND AND SUPPLEMENT		•		•	
Sidewalk Maintenance and Installation			_	•	ACTOR INCOMES AND
to stop by and review the plan and subbace. This is the first Public Hearing w					
Maintenance and Installation Policy.		op.			
DECLIECTED COUNCIL ACTION N			If additional space	is required, attac	ch a separate sheet
REQUESTED COUNCIL ACTION: N	o action.				
For Clerk's Use:		SUPPORT	NG DOCUM	ENTS ATT	ACHED
Motion By:	Resol	ution Ordinar	ce Contract	Minutes	Map
Second By:					
Vote Record: Aye Nay					
Freyberg	Oth	er (specify)	Notice of Publi	c Hearing, Af	fidavit of
Spears Steiner	Pub Pol		Sidewalk Maint	tenance and In	stallation
Norland	101	icy	•		
Dehen					
Wester		¬ ¬ ¬	A		
Workshop		Refer	to:		
X Regular Meeting		Table	until:		
Special Meeting		Other			

NOTICE OF PUBLIC HEARING ON SIDEWALK MAINTENANCE AND INSTALLATION POLICY

NOTICE IS HEREBY GIVEN that the City Council of the City of North Mankato, Minnesota, will meet in the Council Chambers of the Municipal Building, 1001 Belgrade Avenue, North Mankato, Minnesota at 7 p.m. on the 6th day of June 2016, to hold a public hearing to consider the draft Sidewalk Maintenance and Installation Policy.

Such persons as desire to be heard with reference to the proposed Sidewalk Maintenance and Installation Policy will be heard at this meeting.

Dated this 26th day of May 2016

April Van Genderen City Clerk City of North Mankato

AFFIDAVIT OF PUBLICATION

State of Minnesota, ss.

County of Blue Earth

John T. Elchert, being duly sworn, on oath says that he is the publisher or authorized agent and employee of the publisher of the newspaper known as The Free Press and The Land, and has full knowledge of the facts which are stated below:

(A) The newspaper has complied with all of the requirements constituting qualification as a legal newspaper, as provided by Minnesota Statute 331.02, 331.06, and other applicable laws, as amended.

(B) The printed	!		
which is attached	l was cut fr	om the colu	ımns of said
newspaper, and	was printe	d and pub	lished once
each week, for	1 succes	ssive weeks	; it was first
published on	Wednesday	, the	25day of
published on	, 20	16 and wa	s thereafter
printed and publi	shed on eve	ery Wed	nesday to
and including	Wednesday	. the	25 day
printed and publi and including of		$\frac{1}{20}$: $\frac{1}{3}$	nd printed
below is a copy of	the lower o	ease alphab	et from A to
Z, both inclusive,			
being the size and			
tion and publicat	-		ar composi
-			,
•	abcdefghijklmnopq	rstuvwxyz	
Ву	7: M	TILL	
			Publisher
Subscribed and s	worn to befo	ore me on	this ²⁵
day of	May	$_{-}, 20_{}^{16}$.	
Lystin	Noorles	WH	_
Notary Public			-

May 25, 2016

NOTICE OF PUBLIC HEARING
ON SIDEWALK MAINTENANCE
AND INSTALLATION POLICY
NOTICE IS HEREBY GIVEN that
the City Council of the City of
North Mankato, Minnesota, will
meet in the Council Chambers of
the Municipal Building, 1001
Belgrade Avenue, North Mankato,
Minnesota at 7 p.m. on the 6thday
of June 2016, to hold a public hearing to consider the draft Sidewalk
Maintenance and Installation
Policy.
Such persons as desire to be heard
with reference to the proposed
Sidewalk Maintenance and
Installation Policy will be heard at
this meeting.
Dated this 25thday of May 2016

| Isl April Van Genderen
City Clerk
City of North Mankato



Sidewalk Installation & Maintenance Policy

Section 1: INTRODUCTION

(1.1) In 2016, the City of North Mankato has approximately 56 miles of public sidewalks which vary in size, age and quality of condition. Some sidewalks lack connectivity and unmaintained sidewalks create unreasonable hazards for pedestrians. This policy, in addition to existing provisions in the city code and plans adopted by the city of North Mankato outline the installation, replacement, and maintenance policy for public sidewalks in the City.

Section 2: SIDEWALK REPAIR AND REPLACMENT POLICY

- (2.1) As stated in City Code Section 90.026, it is the responsibility of the owner of private property which abuts any sidewalk on public property to maintain such sidewalk in a safe condition. This includes the timely removal of snow and ice as well as the physical condition of the sidewalk. In most cases, the poor conditions of sidewalks are brought to the attention of the City by citizen complaints. Not every inequality or irregularity in the surface of a public sidewalk rises to the level of a defect. To maintain consistency in the process of determining whether a particular sidewalk is in need a replacement or repair, the Sidewalk Inspection Form (Attachment A) will be used to determine if existing sidewalk must be replaced.
- (2.2) If a sidewalk is identified either by complaint or by City Staff to have a condition(s) requiring maintenance or replacement, the City will send a letter by certified mail to the property owner recognized by Nicollet County, that it is necessary to either repair or replace the sidewalk. The property owner will be given sixty (60) days from the date of the letter to make the necessary improvements. The City will pay 60% of the cost to make the necessary improvements and the property owner will pay 40%. If after sixty (60) days the necessary improvements have not been made, the City Council will hold a public hearing regarding the proposed improvement and take action on whether or not the City will complete the improvements and bill the costs of the improvement to the property owner.

Section 3: SIDEWALKS IN NEW SUBDIVISIONS

(3.1) In all new residential subdivisions the installation of a sidewalk is required on at least 1 side of any new residential street in accordance with the specifications listed City Code provision 155.46 (O). The cost of the sidewalk will be the responsibility of the developer or property owner. The location of the sidewalk will be approved by the City Council by resolution approving plans and specifications and ordering advertisement by bids.

Section 4: SIDEWALKS IN STREET RECONSTRUCTION PROJECTS

(4.1) As part of any full street and utility reconstruction project, existing sidewalks will be replaced with the size and location determined by the City Council by resolution approving plans

and specifications and ordering advertisements for bids. If no sidewalk(s) existed prior to street reconstruction, reference will be made to the Future Sidewalk System Development Map (Attachment B) in determining whether or not sidewalk will be installed. All associated costs will be assessed according to the City of North Mankato's Assessment Policy.

Section 5: SIDEWALK SYSTEM GAPS

(5.1) As shown on Future Sidewalk System Development Map (Attachment B), there are "gaps" in the current sidewalk system and the addition of sidewalk segments will provide connectivity. To address these gaps, the City Council may order the installation of sidewalks to provide connectivity and improve the overall sidewalk system during as part of a reconstruction project or install the system to resolve connectivity as funds become available.

Section 6: SIDEWALK DAMAGE CAUSED BY TREE ROOTS

(6.1) When it has been determined the roots of a tree in the public right of way have caused repairable damage to a sidewalk, should the City Forester determine that the tree is healthy, the tree will not be removed because of root damage to an adjacent sidewalk. It shall be the responsibility of the adjacent homeowner or contractor to remove the roots which caused the damage as part of the sidewalk replacement. Should the tree expire or become unsafe as part of this effort, the City will remove the tree.

Section 7: GUIDING PLANS AND POLICIES

(7.1) Decisions related to sidewalk installation or maintenance shall be based on this policy and the following plans, policies and City Code regulations:

A. Complete Streets

The North Mankato City Council Adopted a Complete Streets Policy directing the examination of accommodations for pedestrian and bicycle travel in the preliminary design stage when existing streets are to be reconstructed or new streets are constructed. Pedestrian accommodations may include sidewalks or off street multi-use trails.

B. Safe Routes to Schools

The North Mankato City Adopted a Safe Routes to School Plan for the elementary schools located in the City, including Dakota Meadows Middle School. The Plan includes an action plan for each school to address barriers and concerns for walking and biking to school.

C. Comprehensive Plan

Within the Comprehensive Plan, sidewalks and/or trails are recommended to be adjacent to all Minor Arterial, Major Collector and Minor Arterial roadways. Along Minor Arterial and Major Collector roadways, 8-foot wide bituminous or concrete trail and/or a 6-foot wide concrete sidewalk is recommended on either side of the roadway. Along Minor Collector roadways, 6-foot concrete sidewalk is recommended on at least one side of the roadway while sidewalk location on both sides of the roadway is preferred.

D. Subdivision Regulations

According to the City Code Subdivision Regulations, within all new residential subdivisions, the installation of a sidewalk at least six feet wide is required on at least one side of any new residential street. Wherever feasible, sidewalks will be installed in existing residential subdivisions as circumstances permit.

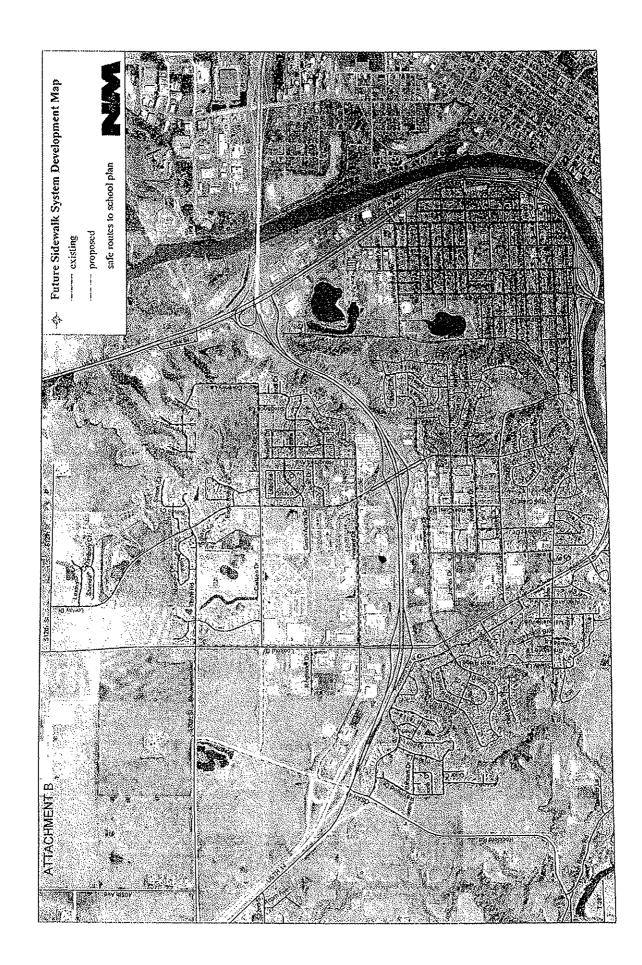
- E. City Code Provisions Related to Sidewalks See Attachment C.
- F. Other relevant policies and plans adopted by the City Council

ATTACHMENT A

SIDEWALK INSPECTION FORM CITY OF NORTH MANKATO



PROPERTY OWNER ADDRESS:	:CT:	
INSPECTOR:	DATE PASSED INS	PECTION:
TYPE 1	TYPE 2	TYPE 3
EWALK	1	SIDEWALK
IS DISPLACED 1	SIDEWALK IS RAISED	 IS DEPRESSED MORE
INCH OR MORE VERTICALLY AT ANY	MORE THAN 4 INCHES	THAN 4 INCHES FROM THE NORMAL LINE OF
POINT IN THE PANEL 1" or more	FROM THE NORMAL LINE OF GRADE	GRADE
	Les Years	PONDS WATER COLLECTS DEBRIS
	4" OR MORE)	
		4" OR MORE
1" or more	THE REAL PROPERTY.	The survey of the second
	t t	
enonoxus dillitatic		
TYPE 4	TYPE 5	TYPE 6
WALK	SIDEWALK	SIDEWALK
IS CRACKED INTO 4 OR MORE PIECES	IS MISSING 3 PIECES OR LESS WITH EACH PIECE BEING LESS	IS SPALLED 75% OR MORE OVER SURFACE
IS MISSING A PIECE EQUAL	THAN 15 SQUARE INCHES, BUT GREATER THAN 4	HAS SPALLED AREA DEEPER THAN 1/2 INCH
TO OR EXCEEDING 15 SQUARE INCHES	SQUARE INCHES	HAS LOOSE OR DETERIORATING
IS MISSING A FULL DEPTH PIECE OF ANY SIZE		DAMAGE OVER THE MAJORITY OF THE SURFACE
		DOES NOT DRAIN PROPERLY
7	**	
TYPE 7	TYPE 8	TYPE 9
7 C C C C F	SIDEWALK	SIDEWALK
OR SURFACE DAMAGE	HAS SEPARATION EQUAL TO OR EXCEEDING 1/2	HAS ONE SEPARATION GREATER THAN 1/4 INCH
SIDEWALK IS SPALLED BETWEEN SO%-7S% OVER	INCH AT ANY POINT IN THE	AND LESS THAN 1/2 INCH AT
SURFACE	PANEL HAS MORE THAN ONE	ANY POINT IN THE PANEL HAS NO OTHER APPARENT
MAJORITY OF THE PANEL DEEMED STRUCTURALLY	SEPARATION	HAZAROS
SOUND WITHOUT CALL STANDARD	HAS ELEVATION OR DRAINAGE ISSUES	
DAMINAGE 133063	HAS SHIFTED MORE THAN	
	2 INCHES B GREATER THAN	ž INCI
		>1/4"<1
DTH OF SIDEWALK:		



ATTACHMENT C

Sidewalk Installation & Maintenance Policy

90.026 SIDEWALK MAINTENANCE

It is the responsibility of the owner of private property which abuts any sidewalk on public property to maintain such sidewalk in a safe condition. Any construction shall conform to the requirements of this section. In the event that the property owner fails to conform to this requirement, then the city may take steps to perform the maintenance requirements and to assess the property owner in accordance with the provisions of this chapter.

90.125 RESPONSIBILITY OF OWNER AND OCCUPANT

The owner and occupant of private property abutting a public sidewalk shall remove accumulated snow from such sidewalk within 48 hours after it stops snowing. Furthermore, such owner and occupant are responsible for either removing ice from such public sidewalk or depositing within 48 hours of accumulation of the ice or snow enough sand and/or salt on the icy sidewalk to provide reasonable safety for the public.

90.126 FAILURE TO MAINTAIN

If the property owner or occupant fails to remove the ice or snow from a sidewalk as required by this section, the city may, without notice to the owner or occupant, remove the snow or ice from the public sidewalks, keeping an accurate account of the cost. The cost shall be assessed to the adjacent property in conformance with the provisions of this chapter.

155.46 STREETS, ALLEYS AND SIDEWALKS

- (O) Within all new residential subdivisions, the installation of a sidewalk is required on at least 1 side of any new residential street. The specifications for sidewalks are as follows:
 - (1) Minimum sidewalk width is 5 feet.
 - (2) Minimum sidewalk depth is 5 inches.
 - (3) Minimum Class 5 aggregate base of 6 inches.
- (P) Sidewalks will be installed in existing residential subdivisions as identified in the Future Sidewalk System Development Map (Attachment A).



OFFICE OF THE MAYOR

PROCLAMATION

WHEREAS, Capstone was established in 1991 with the publication of 48 children's books; and

WHEREAS, Capstone stays true to its core mission of inspiring children's imaginations and igniting their curiosity through well written books and interactive digital platforms; and

WHEREAS, Capstone over the past 25 years has expanded their reach from the library to homes, classrooms, districts and internationally; and

WHEREAS, Capstone's corporate giving program is investing in local literacy education for children by supporting literacy programs, expanding educational opportunities and caring for the environment.

NOW THEREFORE I, Mark Dehen, Mayor of North Mankato, proclaim June 23rd as:

CAPSTONE DAY

in the City of North Mankato and encourage all citizens to celebrate the day by reading a Capstone book and enjoying the festivities.

Dated this 6th day of June 2016.



Mark Dehen, Mayor City of North Mankato







OFFICE OF THE MAYOR

CERTIFICATE OF RECOGNITION


WHEREAS, Randy Knauss, Bob Peterson, Doug Larson and Marilyn Larson have rendered service to this community which deserves special recognition; and


WHEREAS, Randy, Bob, Doug and Marilyn obtained permission to remove buckthorn from a portion of City owned boulevard and wooded area, and spent many hours cutting the buckthorn and removing dead trees from the forest floor; and

WHEREAS, their dedication and zeal in the removal of the noxious buckthorn was appreciated by both the residents of the community and the City of North Mankato staff.

NOW, THEREFORE, on behalf of all our citizens, I am pleased to tender this Certificate of Recognition to Randy, Bob, Doug and Marilyn, with our sincere thanks for their hard work to help beautify the City of North Mankato.

Dated this 6th day of June 2016.













City of North Mankato, MN

Date Range: 6-6-16

Vendor Number Bank Code: APBNK-A	Vendor Name PBNK	Payment Date	Payment Type	Discount Amount	Payment Amount	Number
	Void	05/18/2016	Regular	0	_	84790
	Void	05/18/2016	Regular	0	_	84791
	Void	06/01/2016	Regular	0	_	84813
	Void	06/06/2016	Regular	0	_	84867
00416	1st LINE/LEEWES VENTURES LLC	06/06/2016	Regular	ō	1,362.14	84815
00024	AEM FINANCIAL SOLUTIONS LLC	05/19/2016	Bank Draft	0	11,200.00	DFT0000323
00029	AG SPRAY EQUIPMENT	06/06/2016	Regular	0	107.79	84816
00031	AIM ELECTRONICS, INC.	06/06/2016	Regular	0	134.50	84817
00050	ALPHA WIRELESS COMMUNICATIONS	06/06/2016	Regular	0	205.45	84818
00093	ARNOLD'S OF MANKATO, INC.	06/06/2016	Regular	0	3,400.00	84819
00102	AUDIO EDITIONS	06/06/2016	Regular	0	247.97	84820
00123	BATTERIES+BULBS	06/06/2016	Regular	0	38.75	84821
00129	BCA CRIMINAL JUSTICE TRAINING & EDUCATION	06/06/2016	Regular	0	115.00	84822
00145	BETTER HOUSEKEEPING VACUUMS, INC.	06/06/2016	Regular	0	499.95	84823
00151	BLOEDEL, PETER	06/06/2016	Regular	0	500.00	84824
00174	BOLTON & MENK, INC.	06/06/2016	Regular	0	56,952.65	84825
00182	BOYER TRUCKS	06/06/2016	Regular	0	1,372.10	84826
00187	BRANDT, INC.	06/06/2016	Regular	0	779.00	84827
00194	BRICK HOUSE GRAPHICS	06/06/2016	Regular	0	1,799.49	84828
00195	BROCK WHITE COMPANY LLC	06/06/2016	Regular	0	2,206.16	84829
00206	BRUNTON, COREY	06/06/2016	Regular	0	100.00	84830
00216	C & S SUPPLY CO, INC.	06/06/2016	Regular	0	619.86	84831
00219	CARDMEMBER SERVICE	05/18/2016	Regular	0	15,849.24	84789
00227	CARQUEST AUTO PARTS STORE	06/06/2016	Regular	0	385.94	84832
00234	CENTER POINT ENERGY	06/06/2016	Regular	0	1,931.63	84833
00241	CHARTER COMMUNICATIONS	05/24/2016	Bank Draft	0	7.76	DFT0000332
00252	CITY CENTER PARTNERSHIP	06/06/2016	Regular	0	3,000.00	84834
00255	CITY OF MANKATO	06/06/2016	Regular	0	79,000.00	84835
00276	COCA-COLA REFRESHMENTS USA, INC.	06/06/2016	Regular	0	90.00	84836
02058	CONSOLIDATED COMMUNICATIONS	05/18/2016	Regular	0	209.70	84792
02058	CONSOLIDATED COMMUNICATIONS	05/26/2016	Bank Draft	0	32.06	DFT0000334
02058	CONSOLIDATED COMMUNICATIONS	05/26/2016	Bank Draft	0	29.91	DFT0000335
02058	CONSOLIDATED COMMUNICATIONS	05/26/2016	Bank Draft	0	52.44	DFT0000336
02058	CONSOLIDATED COMMUNICATIONS	05/26/2016	Bank Draft	0	159.29	DFT0000337
00312	CULVER'S OF NORTH MANKATO	06/06/2016	Regular	0	100.00	84837
00320	DAIRY QUEEN WEST	06/06/2016	Regular	0	62.80	84838
00322	DALCO	06/06/2016	Regular	0	1,397.06	84839
00336	DELTA DENTAL	05/27/2016	Regular	0	947.40	84810
00337	DEMCO, INC.	06/06/2016	Regular	0	102.98	84840
02275	DEM-CON MATERIALS & RECOVERY	06/06/2016	Regular	0	1,433.70	84841
00343	DH ATHLETICS LLC	06/06/2016	Regular	0	500.00	84842
00376	EESLEY, THOMAS	06/06/2016	Regular	0	100.00	
02318	ENVISION LAB	06/06/2016	Regular	0	3,000.00	84844
00401	EXPRESS SERVICES, INC.	06/06/2016	Regular	0	1,236.43	84845
02343	EXTREME SOUND & LIGHTS	06/06/2016	Regular	0	300.00	84846
00404	FASTENAL COMPANY	06/06/2016	Regular	0	54.06	84847
00409	FERGUSON ENTERPRISES, INC #1657	06/06/2016	Regular	0	257.02	84848
00432	FLEETPRIDE	06/06/2016	Regular	0	882.63	84849
00447 00456	FREE PRESS	06/06/2016	Regular	0	129.01	
00459	FROMM'S AUTO, INC.	06/06/2016	Regular	0	98.75	84851
00460	FULL CIRCLE ORGANICS LLC	06/06/2016	Regular	0	600.00	84852
00462	G & H READY MIX, LLC	06/06/2016	Regular	0	404.00	84853
00463	G & K SERVICES G & L AUTO SUPPLY, LLC	06/06/2016	Regular	0	345.08	84854
01098	GILLETTE GROUP/PEPSI-COLA	06/06/2016	Regular	0	503.06	84855
01098	GILLETTE GROUP/PEPSI-COLA	05/19/2016 06/06/2016	Regular Regular	0	1,153.80	84800
02289	GISLASON & HUNTER LLP	06/06/2016	Regular	0	5,289.20	84856
00493	GOODWIN, TONY	06/06/2016	Regular	0	33.00	84857
00508	GREEN TECH RECYCLING, LLC	06/06/2016	Regular	0	300.00	84858
00517	H & L MESABI	06/06/2016	Regular	0	4,240.00	84859 84860
02345	HALF PINT HORSE FOUNDATION	06/06/2016	Regular	0	738.17 300.00	84860 84861
00525	HANCOCK CONCRETE PRODUCTS LLC	06/06/2016	Regular	0	1,436.00	
		00/00/2010		U	1,430.00	84862

00538	HAWKINS, INC.	06/06/2016	Regular	0	1,852.24	84863
	HELLER, SARAH	05/24/2016	Regular	0	65.24	84808
00595	HY-VEE, INC.	05/18/2016	Regular	0	237.62	84793
00595	HY-VEE, INC.	06/06/2016	Regular	0	472.69	84864
00596	I & S GROUP, INC.	06/06/2016	Regular	0	5,709.00	84865
00600	ICMA RETIREMENT TRUST ROTH IRA	05/24/2016	Regular	0	650.00	84803
00601	ICMA RETIREMENT TRUST-457	05/24/2016	Regular	0	2,715.00	84804
00608	INGRAM LIBRARY SERVICES	06/06/2016	Regular	0	2,332.03	84866
00609	INMAN, RICH	06/06/2016	Regular	0	235.00	84868
00639	JOHN DEERE FINANCIAL	06/06/2016	Regular	0	91.12	84869
00653	JONCKOWSKI, DICK	06/06/2016	Regular	0	200.00	84870
00657	JT SERVICES	06/06/2016	Regular	0	533.87	84871
00664	JWP SCHOOLS	05/24/2016	Regular	0	45.84	84809
00688	KENDELL DOORS & HARDWARE, INC	06/06/2016	Regular	0	93.00	84872
00733	LAKES GAS CO #10	05/19/2016	Regular	0	106.31	84801
00733	LAKES GAS CO #10	06/06/2016	Regular	0	105.40	84873
00746	LAW ENFORCEMENT LABOR SERVICES, INC.	05/24/2016	Regular	0	490.00	84805
02346	LAWRENCE, KIM	06/06/2016	Regular	0	43.50	84874
00749	LAWSON PRODUCTS, INC	06/02/2016	Bank Draft	0	440.46	DFT0000340
02344	LEIGHTRONIX	06/01/2016	Regular	0	2,988.00	84811
00776	LLOYD LUMBER CO.	06/06/2016	Regular	0	1,248.21	84875
00789	LOWRY, LUCY	06/06/2016	Regular	0	31.86	84876
00795	MAAS, GREG	06/02/2016	Regular	0	100.00	84814
00797	MAC TOOLS DISTRIBUTOR	06/06/2016	Regular	0	419.98	84877
00819	MANKATO FORD, INC.	06/06/2016	Regular	0	359.00	84878
00829	MANKATO PUBLIC SCHOOLS	06/06/2016	Regular	0	141.00	84879
02348	MANKATO/NORTH MANKATO AREA PLANNIN-		Regular	0	4,098.09	84880
00847	MATHESON TRI-GAS, INC.	06/06/2016	Regular	0	150.89	84881
00851	MAYO CLINIC HEALTH SYSTEM - MANKATO	05/16/2016	Bank Draft	0	1,772.00	DFT0000322
00860 02347	MCFOA	06/06/2016	Regular Regular	0	70.00 250.00	84882 84883
00874	MELISSA MARIE PHOTOGRAPHY MENARDS-MANKATO	06/06/2016 06/06/2016	Regular	0	302.51	84884
00874	MIDSTATES EQUIPMENT & SUPPLY	06/06/2016	Regular	0	110.49	84885
00920	MINNESOTA DEPARTMENT OF HEALTH	06/06/2016	Regular	0	8,109.00	84886
00902	MINNESOTA IRON & METAL CO	06/06/2016	Regular	0	132.00	84887
00934	MINNESOTA PETROLEUM SERVICE	06/06/2016	Regular	0	206.00	84888
00935	MINNESOTA PIPE & EQUIPMENT	06/06/2016	Regular	0	5,439.28	84889
00951	MINNESOTA TRUCK & TRACTOR, INC.	06/06/2016	Regular	0	181.33	84890
00910	MINNESOTA VALLEY TESTING LAB, INC.	06/06/2016	Regular	0	218.00	84891
00989	MOUNT OLIVE BOOSTER CLUB	05/19/2016	Regular	0	72.69	84802
00997	MTI DISTRIBUTING CO	06/06/2016	Regular	0	1,274.67	84892
01009	NAPA AUTO PARTS - MANKATO	06/06/2016	Regular	0	33.77	84893
01010	NATIONAL INSURANCE SERVICES OF WI, INC.	05/18/2016	Regular	0	110.50	84794
01010	NATIONAL INSURANCE SERVICES OF WI, INC.	05/18/2016	Regular	0	1,119.02	84795
01010	NATIONAL INSURANCE SERVICES OF WI, INC.	05/18/2016	Regular	0	563.37	
01018	NCPERS MINNESOTA-UNIT 662400	05/24/2016	Regular	0	192.00	84806
01033	NEWMAN TRAFFIC SIGNS	06/06/2016	Regular	0	85.44	84894
02349	NMPD	06/06/2016	Regular	0	100.00	84919
01052	NORTH CENTRAL INTERNATIONAL	06/06/2016	Regular	0	14,899.00	84895
01057	NORTH MANKATO MOTOR VEHICLE REGISTRA	06/06/2016	Regular	0	12.00	84896
01078	OLYMPIC FIRE PROTECTION CORP.	06/06/2016	Regular	0	605.00	84897
01083	OVERDRIVE, INC.	06/06/2016	Regular	0	2,329.52	84898
01084	OVERHEAD DOOR CO. OF MANKATO, INC.	06/06/2016	Regular	0	74.00	84899
02005	PANTHEON COMPUTERS	06/06/2016	Regular	0	2,477.84	84900
01099	PET EXPO DISTRIBUTORS	06/06/2016	Regular	0	50.00	84901
01106	PETTY CASH	06/06/2016	Regular	0	176.23	84902
01133	POWERPLAN	06/06/2016	Regular	0	978.08	84903
01136	PRAIRIE RESTORATIONS, INC.	06/06/2016	Regular	0	1,726.20	
01170	RAMY TURF PRODUCTS	06/06/2016	Regular	0	340.00	
01179	RED FEATHER PAPER CO.	06/06/2016	Regular	0	635.20	
01184	REHRIG PACIFIC COMPANY	06/06/2016	Regular	0	5,742.00	
01190	REINHART FOODSERVICE LLC	06/06/2016	Regular	0	2,578.08	
01211	RIVER BEND BUSINESS PRODUCTS	06/06/2016	Regular	0	1,128.02	
02235	RIVER CITY ELECTRIC CO	06/06/2016	Regular	0		84910
02325	RIVER REGION COOPERATIVE - BCA	06/06/2016	Regular	0	2,333.00	
01236	SAM'S CLUB	06/06/2016	Regular	0	90.00	
02350	SHRED RIGHT	06/06/2016	Regular	0	409.50	
01281	SIGN PRO	06/06/2016	Regular	0	60.50	
01286	SKARPOHL PRESSURE WASHER SALES	06/06/2016	Regular	0	146.00	
01079 02205	SMC-SOUTHERN MINNESOTA CONSTRUCTION		Regular Regular	0	1,712.97 906.25	
02203	SMITH LAWN AND LANDSCAPE	06/06/2016	neguiai	v	300.45	0431/

01295	SNELL MOTORS, INC	06/06/2016	Regular	0	390.61	84918
01322	SPRINT	05/24/2016	Bank Draft	0	75.05	DFT0000333
01335	STAPLES ADVANTAGE	06/06/2016	Regular	0	979.70	84920
02351	STEVE'S DRYWALL	06/06/2016	Regular	0	1,415.00	84921
01352	STREICHER'S, INC	06/06/2016	Regular	0	270.00	84922
01377	TELRITE CORPORATION	05/18/2016	Regular	0	204.69	84797
01398	TIESLER, JOSHUA	06/06/2016	Regular	0	100.00	84923
01402	TIRE ASSOCIATES	06/06/2016	Regular	0	3,785.45	84924
01419	TRAVERSE DES SIOUX LIBRARY COOPERATIVE	06/06/2016	Regular	0	2,352.60	84925
01432	TWIN RIVERS COUNCIL FOR THE ARTS	06/06/2016	Regular	0	1,250.00	84926
01433	TYLER TECHNOLOGIES	06/06/2016	Regular	0	10,567.75	84927
02041	ULINE	06/06/2016	Regular	0	76.47	84928
01441	UNITED RENTALS, INC.	06/06/2016	Regular	0	65.00	84929
01443	UNITED STATES POSTAL SERVICE	06/06/2016	Regular	0	2,000.00	84930
01445	UNITED WAY INC	05/24/2016	Regular	0	166.47	84807
01465	VANEPS, ERIC	06/06/2016	Regular	0	100.00	84931
01470	VERIZON WIRELESS	05/18/2016	Regular	0	439.14	84798
01473	VERSCHELDE, DAVID	06/06/2016	Regular	0	100.00	84932
01477	VIKING ELECTRIC SUPPLY, INC.	06/06/2016	Regular	0	295.53	84933
01478	VIKING FIRE & SAFETY LLC	06/06/2016	Regular	0	103.59	84934
01489	VOYAGEUR WEB	06/06/2016	Regular	0	280.00	84935
02352	VSI	06/06/2016	Regular	0	202.50	84936
02340	WALRATH, TORREY	06/06/2016	Regular	0	100.00	84937
01523	WENZEL AUTO ELECTRIC CO	06/06/2016	Regular	0	307.00	84938
01524	WERNER ELECTRIC SUPPLY	06/06/2016	Regular	0	84.36	84939
01525	WEST CENTRAL SANITATION, INC.	06/06/2016	Regular	0	20,770.25	84940
01552	WW BLACKTOPPING, INC	06/06/2016	Regular	0	3,568.40	84941
01557	XCEL ENERGY	05/18/2016	Regular	0	58.74	84799
01557	XCEL ENERGY	06/01/2016	Regular	0	21,960.79	84812
01562	ZAHL EQUIPMENT SERVICE, INC.	06/06/2016	Regular	0	7,986.72	84942
01568	ZIEGLER, INC.	06/06/2016	Regular	0	27.48	84943

Bank Code APBNK Summary

	Payable	Payment		
Payment Type	Count	Count	Discount	Payment
Regular Checks	504	151	0.00	360,686.31
Manual Checks	0	0	0.00	0.00
Voided Checks	0	4	0.00	0.00
Bank Drafts	9	9	0.00	13,768.97
EFT's	0	0	0.00	0.00
	513	164	0.00	374,455.28

Authorization Signatures

All Council

The above manual and regular claims lists are appl	roved by:
MARK DEHEN- MAYOR	
KIM SPEARS- COUNCIL MEMBER	
DIANE NORLAND- COUNCIL MEMBER	
WILLIAM STEINER- COUNCIL MEMBER	

ROBERT FREYBERG- COUNCIL MEMBER

RESOLUTION APPROVING DONATIONS/CONTRIBUTIONS/GRANTS

WHEREAS, the Minnesota Statute 465.03 and 465.04 allows the governing body of any city, county, school district or town to accept gifts for the benefit of its citizens in accordance with terms prescribed by the donor;

NOW, THEREFORE, BE IT RESOLVED BY THE CITY COUNCIL OF THE CITY OF NORTH MANKATO, MINNESOTA, that the following donations/contributions/grants are approved as follows:

Donor	Restriction	Amount
Mary Hoffman	Library-Endowment Fund	\$50.00
Thursday Reading Club	Library-Endowment Fund	\$20.00
Sherry Miller	Library-Endowment Fund	\$35.00
Tom and Sandra Kwolek	Library-Endowment Fund	\$500.00
Diane Cattrysse	Adopt-A-Family Swim Pass Donations	\$80.00
Vicki Lauruhn & Thomas Hager	Adopt-A-Family Swim Pass Donations	\$40.00
Jeffrey & Laura Evenson	Adopt-A-Family Swim Pass Donations	\$25.00
Eugene Buckley	Adopt-A-Family Swim Pass Donations	\$40.00
Diane and Larry Norland	Adopt-A-Family Swim Pass Donations	\$40.00
Billy & Patti Steiner	Adopt-A-Family Swim Pass Donations	\$40.00
		\$870.00

Adopted by the City Council th	is 6 th day of June 2016.	
	 Mayor	
City Clerk		

RESOLUTION APPOINTING ELECTION JUDGES

BE IT RESOLVED BY THE CITY COUNCIL OF THE CITY OF NORTH MANKATO, MINNESOTA, that the following individuals are hereby appointed to serve as election judges for the Primary Election on August 9, 2016 and the General Election on November 8, 2016:

Aaron Devlaeminck **Gustav Sandborg** Michael Wilen **Heather Anderson** Michele Goettl Angela Kelly **Anthony Ulmen** Helen Neir Michelle Smith April Van Genderen Nancy Gehrke Jaci Kopet Arlene Glaser Nancy Meyer James Hirvela Bernard Bastian James Smith Norman Madson Beth Hoffman Jan Johnson Patricia Sullivan **Bob Mever** Jan Kemp Patty Hooey **Bonita Swanson** Jean Johnson Paul Streit Jessica Ryan Richard Swanson **Bonnie Shult** Byron Tungsvik Jim Kirschbaum Roger Lovik Carol Boruff Jim Middleton Ronald Schmidt Carol Frederick Karen Etzell Rose Wilson Carol Schultz Kathy Mork **Roy Schultz** Carolyn Lovik Kay Kendall Sally Kassuelke Catherine Atchley Kay VanBuskirk Sharon Hohertz Charles Johnson **Kristen Walters** Sharon Mock Cher Joel Lorraine Hansen Sid McGee **Daniel Oliver** Lorraine Klaseus Steve Mork Daryl Meyer Lowell Johnson Steven Luther **David Bullert** Lynda Ernst Susan Klute **David Hudson** Lynn Schreiner Teresa Pratt Deb Salzwedel Marcella Eilders Terri McGee Deborah Filter Margaret Westphal **Thomas Schlosser** Debra Johnson Margaruitte Bruner **Thomas Senden** Diane Cattrysse Marilyn Streit Thomas Wilcox Diane Meyers Mark Midler Vicki Hunter **Dorothy Anderson** Mark Miklas Vicki Trudeau **Edward Hohertz** Marlys Sturm Wanda Widerich **Elaine Schilling** Mary Clare Wyrowski Wesley Judkins **Ernest Geistfeld** William Halstead Mary Nere Mary Zellmer **Eunice Simonson Gary Sandvig Gary Zellmer** Adopted by the City Council this 6th day of June 2016. Mayor City Clerk





May 10, 2016

Rich Inman City of North Mankato 1001 Belgrade Ave North Mankato, MN 56003

Dear Mr. Inman:

Thank you for submitting an application for a CenterPoint Energy Community Partnership Grant.

I am pleased to inform you that a grant in the amount of \$1700 has been awarded to the City of North Mankato for automatic defibrillators.

We would appreciate the opportunity to present the Community Partnership Grant check at a council meeting in June, July or August.

Please provide the following information via fax to Community Relations at 612-321-4812 or return via email to: beth.brown@centerpointenergy.com

June, July and August Council meetings:

Dates:

Time:

Location:

Name of contact and phone number to schedule attendance:

We will coordinate with a CenterPoint Energy representative to attend and present the Community Partnership Grant check.

Congratulations and thank you for making safety a top priority in your community.

Sincerely,

Jean Krause

Director, Community Relations

Jest Jause

CITY OF NORTH MANKATO REQUEST FOR COUNCIL ACTION



Agenda Item: #13A	Department: Fire Department	Council Meeting Date: 06/06/16
TITLE OF ISSUE: Consider Approving	g Purchase of a 2006 Pierce Enf	orcer 75' Ladder Truck.
BACKGROUND AND SUPPLEMENT		_
searching for a replacement for their 3- useful life. Fire Chief Rich Inman will		
userui iiie. Tire emer Rien Imman wiii	present into mation on the sear	en 101 a replacement aparatus.
∞n		
Ø ₽		
REQUESTED COUNCIL ACTION: A	nnrove nurchase of 2006 Pierce	If additional space is required, attach a separate sheet Enforcer 75' Ladder Truck.
	pprove purchase or 2000 Fieree	Zanoren /o Zanuer 11uen
For Clerk's Use:	SUPPORT	ING DOCUMENTS ATTACHED
Motion By:	Resolution Ordina	nce Contract Minutes Map
Second By:		
Vote Record: Aye Nay		
Freyberg		Letter from Search Committee, cations Sheet, Informational sheet on
Spears Steiner	2006 Pierce Enfo	
Norland	-	
Dehen		
Workshop	Refe	r to:
X Regular Meeting	Tabl	e until:
Special Meeting	Othe	r:



City of North Mankato, Minnesota

To: John Harrenstein, City Administrator

From: Rich Inman, Fire Chief

Date: June 2, 2016

Re: Ladder truck purchase

Purpose

The current Ladder Truck is a 1982. While it has served the community well over the years, it has exceeded its useful life, and was budgeted to be replaced in the 2016-2021 Capital Improvement Plan. The following outlines the process, results, and recommendations that we followed.

Process

A committee was formed from members of the Fire Department, Public Works, and City Administration to develop a Preferred Specification Outline (the document is included in the packet) taking into consideration the type, age, mechanical, and other safety features to guide the search process. It was also determined that we would search for a used truck in order to fill this need because of the cost of new apparatus, and so we also knew that we would have to weigh the attributes of any apparatus we found against these preferred specifications and make choices as to what was most important. The fire department began searching for a suitable replacement by contacting area Fire Departments and new/used apparatus dealers with the hopes of finding suitable options.

Results

Five different apparatus' were considered for purchase and 3 of the fire trucks were personally viewed by members of the search committee. Of the overall 5 units, two were discounted because of age and condition, and one was discounted because (one of several reasons) the manufacture is no longer in business, so support was questionable. Most recently, the search committee identified a vehicle at a used fire apparatus dealer in southern MO. The truck is a 2006 Pierce Enforcer, 75' Single-Axle, Quint (pump, water tank, fire hose, aerial device, and ground ladders) type apparatus. The committee recommends this truck be purchased for several reasons:

- 1) The truck checks off nearly every specification outlined prior to beginning the search.
- 2) The truck is manufactured by a high-quality fire apparatus manufacturer and is the same brand (Pierce Manufacturing) as our two newest pumper trucks.
- 3) Training on the new apparatus will be very minimal as the general layout and function of the truck is identical to the two Pierce pumper trucks that we currently employ.
- 4) Budget-wise, the truck fits the anticipated cost of replacement within 4% of the budgeted amount in the Capital Improvement Plan of \$400,000.
- 5) The truck comes from a fire apparatus dealer with a good reputation who stands behind the truck with up-front servicing, refurbishing and a 6-month 50/50 powertrain (engine, transmission, and pump) warranty. It is a used vehicle, but we would at least have support during the initial commissioning.

It is the recommendation of the Search Committee that we proceed with purchasing the identified apparatus, and that we set a date of middle to late June to go and pick-up the truck. Once back in North Mankato, the truck would be outfitted with the necessary loose equipment and hose and placed into service by the middle of July.

Recommendation: Staff recommends the City Council approve purchase of the 2006 Pierce Enforcer fire engine.

Documented: Jan 29th, 2015

TOPIC: Preferred Specifications for the purchase of a used Aerial Fire Truck in 2016

Age:

2006 or newer

Equipment Manuals:

Must be included

Color:

Red (Minimize paint/decal cost)

Aerial Length:

75-105ft, aluminum preferred, must have side rails

Aerial Device:

Ladder preferred but may consider platform

Aerial Waterway:

Yes (Pre-piped)

Aerial Tip Controls:

Remote capable at the base of aerial unit

Aerial Tip Weight:

350 lbs. (Minimum while flowing)

Aerial Lighting:

Preferred

Pump Size:

1,500 - 2,000 gpm (2,000 gpm preferred)

Pump Testing:

Shall be current

Ladder Testing:

Shall be current

Electronic Governor:

Yes

Tank Size:

Minimum 300 gallons

Axle(s):

Single preferred but would consider tandem

Transmission:

Automatic

Engine Brake:

Yes

Seating:

Minimum 4 personnel (Preferred 5-6)

Generator:

Yes (gas or hydro drive)

Scene Lighting:

Yes

Foam Capability:

Yes

Winter Ready:

Yes it should be ready for service in Minnesota

Tire Chains:

Preferred

Ground Ladder Storage: Yes



Unit: 2006 Pierce Enforcer 75' Ladder (Overall Length = 36'-5", Overall Height = 11'-5") Powertrain: CAT C-9 400 HP Diesel w/Allison Auto. Trans. (Mileage = 72,968 Hours = 4,821) Fire Pump: 1,500 GPM Waterous CSU Tank Size: 500 Gallon Poly **Discharges:** $2-1\frac{1}{2}$ " Crosslays, $1-2\frac{1}{2}$ " Crosslay, $1-2\frac{1}{2}$ " Right Side, 1-5" Right Side, $2-2\frac{1}{2}$ " Left Side, 1-1 1/2" Front and Aerial Water way Compartments: Compartments - Both Sides full height rescue style with roll up doors Aerial Ladder: 75' 3-Section Aluminum Ladder w/Pinnable Waterway (Hrs. = 385) 35' 3-Section Extension, 24' 2-Section Extension, (2) 16' Roof, and 10' Attic **Ground Ladders:** Misc. Equipment: Extended Front Bumper Generator, Harrison PTO/Hyd 10,000 Watt Quartz Scene Lights (Qty. 2) Whelen Traffic Advisor SCBA Seats (Qty. 5) SCBA Bottle Holders in Wheel Wells Federal O Siren Aluminum Wheels Akron Master Stream **Included Options:** Pump House Enclosure and Heater Truck Lettering and Graphics F.O.B. Rogersville, MO\$415,000.00 Includes current aerial and pump test. 6 Month Power Train 50/50 Warranty includes Engine, Transmission, and Pump

Accepted By:

Date:

Title:_____

CITY OF NORTH MANKATO REQUEST FOR COUNCIL ACTION



Agenda Item: #13B	Department: City Administrator	Council Meeting Date: 06/06/16
TITLE OF ISSUE: Receive Results of t Events.	he North Kato Ideas Questionn	aire and Brewing Ideas for North Kato
BACKGROUND AND SUPPLEMENT Harrenstein and Planning Analyst Keit REQUESTED COUNCIL ACTION:		view the memo from Administrator If additional space is required, attach a separate sheet
REQUESTED COUNCIL ACTION.		
For Clerk's Use:	SUPPORT	ING DOCUMENTS ATTACHED
Motion By: Second By: Vote Record: Aye Spears Steiner Norland Dehen	Resolution Ordinal Other (specify)	nce Contract Minutes Map
Workshop X Regular Meeting Special Meeting	Reference Table Othe	e until:



To: Mayor Dehen & City Council

From: John Harrenstein, City Administrator

Courtney Kietzer, Planning Analyst

Date: May 27, 2016

Re: North Kato Ideas Questionnaire / Brewing Ideas report

BACKGROUND

In April of this year staff recommended two citizen engagement techniques be used to gather resident feedback on a variety of topics. The first was a questionnaire sent to citizens asking them to rank various projects associated with parks and recreation. The second, "Brewing Ideas for North Mankato" was a wide ranging discussion aimed at gathering citizen feedback on existing and potential undertakings of the city of North Mankato. The purpose of this memo is to present the feedback gathered from both citizen engagement efforts.

NORTH KATO IDEAS QUESTIONAIRRE

Approximately 5,190 questionnaires (see attachment A) were mailed to North Mankato residents in the March utility bill. A total of 851 questionnaires were returned via utility drop box or mail and 258 questionnaires were completed on-line (www.northkatoideas.com). This amounts to a response rate of 21%. Of the 851 questionnaires that were returned in the utility drop box, 199 responses ranked projects differently than the suggested "ranked choice" method of selecting the seven most important projects. Despite this variation in response method, 143 of those responses were also aggregated for consideration. Fifty six (56) responses submitted from the utility drop boxes were unable to be aggregated, however, any written comments from those 56 responses were recorded.

In addition, North Mankato residents were given the opportunity to recommend projects not listed on the questionnaire. The compilation of those ideas and comments can be reviewed on attachment B.

COMPARING PRIORITIES & DEGREE OF SUPPORT

One way of examining the priorities of citizens based on the feedback received on the questionnaires is to rank projects by the number of times a project was selected as #1 (Most Important). Another way to compare the responses is ranking projects by the number of times they were selected as a priority regardless if it was ranked as #1, 2, 3, 4, 5, 6, or 7. Below is a side by side comparison of both online and mail responses displayed by #1 ranked projects and projects with the highest number of votes overall.

COMBINDED RESPONSES (on-line and mail in response)

Excluding the N/A response option (N/A represents responses that ranked choices in order of preference, but did not make seven selections), the same eight projects topped the list of responses for both #1 vote and those that were most often selected by respondents.

Ranked #1 (Most Important)			Most # of Votes		
Rank	Project	Responses	Rank	Project	Responses
I	Build ice arena in Caswell Park	162	1	Upgrade Spring Lake Park Swim Facility	549
2	Build aquatic facility in Caswell Park	145	2	Construct restrooms in Spring Lake Park	521
3	Build a covered shelter/restrooms in Benson	91	3	Build a covered shelter/restroom in Benson	494
4	Construct restrooms in Spring Lake Park	75	4	Re-establish trail from Bluff to Spring Lake	493
5	Upgrade Spring Lake Park Swim Facility	72	5	Build aquatic facility in Caswell Park	483
6	Improve Pedestrian safety on Lookout Dr.	68	6	Build ice arena in Caswell Park	455
7	Re-establish trail from Bluff to Spring Lake	60	7	N/A	478
8	Expand the Taylor Library	56	8	Expand the Taylor Library	400
9	Build indoor turf facility at Caswell park	43	9	Improve pedestrian safety on Lookout Drive	395
10	N/A	34	10	Improve outdoor hockey rink and warming house at Spring Lake Park	375
11	Pedestrian improvements along Belgrade Ave	25	11	Pedestrian improvements along Belgrade Ave	309
12	Recognize historic sites	19	12	Build indoor turf facility at Caswell Park	309
13	Improve outdoor hockey rink and warming house at Spring Lake Park	18	13	Build a natural play area in Benson Park	309
14	Build a natural play area in Benson Park	14	14	Recognize historic sites	245
15	Construct bridge crossing over pond in Benson Park	14	15	Installation of public art throughout the community	242
16	Installation of public art throughout the community	10	16	Construct bridge crossing over pond in Benson Park	165
17	Build informal educational amphitheater in Benson Park	4	17	Build an informal educational amphitheater in Benson Park	148
	TOTAL	910		TOTAL	6370

MAIL IN / UTILITY DROP BOX RESPONSES

Responses that were submitted in the utility drop-box or by mail closely resemble the results of the combined total with a few noticeable exceptions. In this category, the ice arena dropped in ranking from one to five in receiving the total number of #1 votes and dropped out of the top eight for most votes given. Another noticeable changes is that pedestrian safety on Lookout Drive moved into the top eight for most votes received in the mail in / utility drop box responses.

	#1 Ranked		Most Votes	
Rank	Project	Response	Project	Response
J	Build aquatic facility at Caswell Park	102	Upgrade Spring Lake Park Swim Facility	399
	Build a covered shelter and restroom in			
2	Benson Park	72	Construct restrooms in Spring Lake Park	394
3	Construct restrooms in Spring Lake Park	63	N/A	387
4	Upgrade Spring Lake Park Swim Facility	63	Re-establish trail from Bluff park to Spring Lake Park	371
5	Build ice arena at Caswell Park	58	Build a covered shelter and restroom in Benson Park	355
6	Expand the Taylor Library	53	Expand the Taylor Library	322
7	Improve pedestrian safety on Lookout Drive	50	Build aquatic facility at Caswell Park	312
8	Re-establish trail from Bluff to Spring Lake	50	Improve pedestrian safety on Lookout Drive	280
9	N/A	34	Pedestrian improvements along Belgrade Ave	241
10	Build indoor turf facility at Caswell Park	23	Improve outdoor hockey rink and warming house at SLP	236
11	Pedestrian improvements along Belgrade Ave	23	Build ice arena at Caswell Park*	230
12	Recognize historic sites	19	Build a natural play area in Benson Park	211
13	Improve outdoor hockey rink and warming house at Spring Lake Park	16	Installation of public art throughout the community	205
14	Build a natural play area in Benson Park	8	Recognize historic sites	202
15	Construct bridge crossing over pond in Benson Park	8	Build indoor turf facility at Caswell Park	192
16	Installation of public art throughout the community	8	Construct bridge crossing over pond in Benson Park	131
17	Build an informal educational amphitheater in Benson Park	2	Build an informal educational amphitheater in Benson Park	96
TOTAL		652	TOTAL	4564

On-line Responses

On-line responses clearly favored indoor facilities as opposed to investment in existing infrastructure. This is likely linked to a mobilization effort from indoor sporting participants as well as a greater comfort of using on-line resources by a younger demographic more likely to support indoor recreation. Noticeable differences from the on-line responses compared to the combined responses is that the Taylor Library moves out of the top eight responses and indoor turf moved into the top eight.

	#1 Ranked		Most Votes	
Rank	Project	Response	Project	Response
1	Build ice arena at Caswell Park	104	Build ice arena at Caswell Park	225
2	Build aquatic facility at Caswell Park	43	Build aquatic facility at Caswell Park	171
3	Build indoor turf facility at Caswell Park*	20	Upgrade Spring Lake Park Swim Facility	150
4	Build a covered shelter and restroom in Benson Park	19	Build a covered shelter and restroom in Benson Park	139
5	Improve pedestrian safety on Lookout Drive	18	Improve outdoor hockey rink and warming house at Spring Lake Park	139
6	Construct restrooms in Spring Lake Park	12	Construct restrooms in Spring Lake Park	127
7 8	Re-establish trail from Bluff Park to Spring Lake Park Upgrade Spring Lake Park Swim Facility	10	Re-establish trail from Bluff Park to Spring Lake Park	122 117
9	Build a natural play area in Benson Park	6	Build indoor turf facility at Caswell Park	
y		l	Improve pedestrian safety on Lookout Drive	115
10	Construct bridge crossing over pond in Benson Park	6	Build a natural play area in Benson Park	98
11	Expand the Taylor Library*	3	N/A	91
12	Improve outdoor hockey rink and warming house at Spring Lake Park	2	Expand the Taylor Library	78
13	Pedestrian improvements along Belgrade Ave	2	Pedestrian improvements along Belgrade Ave	68
14	Build an informal educational amphitheater in Benson Park	2	Build an informal educational amphitheater in Benson Park	52
15	Installation of public art throughout the community	2	Recognize Historic Sites	43
16	N/A	0	Installation of public art throughout the community	37
17	Recognize Historic Sites	0	Construct bridge crossing over pond in Benson Park	34
TOTAL		258	TOTAL	1806

QUESTIONNAIRES SUBMITTED WITH ANOTHER RANKING METHOD

There were 143 mail-in questionnaires that were submitted using an alternative ranking method other than the "ranked choice" method. Some of these responses ranked everything with a single number while others selected a few projects and listed the same number for each project. These submittals did not always limit their responses to seven projects listed in priority order. The responses from these submittals were ranked according to total number of votes received, the least number of votes indicating the more popular project. For projects that did not receive a number the value of 9 was awarded to indicate least popular and therefore increase the score which would indicate less support for the project.

The results of these 143 submissions differ very slightly from the combined responses except in this subset of responses, all indoor recreation options with the exception of the Taylor Library fell below the top eight responses. In their place were *Recognize Historic Sites* and *Improve Outdoor Hockey Rink and Warming House at Spring Lake Park*.

Rank	Project					
1	Construct restrooms in Spring Lake Park (south side of park near ball fields)					
2	Upgrade Spring Lake Park Swim Facility					
3	Build a covered shelter and restroom at Benson Park					
4	Expand the Taylor Library					
5	Improve pedestrian safety on Lookout Drive (From Lee Blvd to Marie Ln)					
6	Re-establish trail from Bluff Park to Spring Lake Park					
7	Recognize Historic Sites					
8	Improve Outdoor Hockey Rink and Warming House at Spring Lake Park					

WHAT DID WE MISS RESPONSES

Citizens were given the opportunity to list ideas other than the choice given for prioritization. There are several themes that were consistent among citizen responses for this including building restrooms at city parks, updating playground equipment, constructing a water park and other indoor recreational facilities, the Tschol Property, Community events & beautification, improved street maintenance, trails, and others. Several easy to implement ideas were shared and staff will report out on action items at a later date.

BREWING IDEAS FEEDBACK

Brewing Ideas came about when the City approached Envision Lab to learn about how we could help with a public engagement effort to help clarify and build upon ideas from citizen input through two Public Engagement Design Lab sessions. The City launched www.northkatoideas.com and sent residents a survey questionnaire that provided them 910 responses. The public engagement sessions brought citizens through the same process on April 19th & May 10th from 6-8:30 pm. Together we explored 3 questions that were designed to build a shared vision and clarify what mattered most to citizens as their community goes forward. Representatives from the Envision Lab will present the findings of their report at the regular council meeting on June 6th.

SUMMARY

1. 8 to 10 projects were consistently considered most popular by priority ranking or total votes given on the North Kato Questionnaire

Upgrade Spring Lake Park Swim Facility	Construct restrooms in Spring Lake Park
Improve Pedestrian safety on Lookout Dr.	Improve Outdoor Hockey Rink and Warming House at Spring Lake Park
Re-establish trail from Bluff to Spring Lake	Build ice arena in Caswell Park
Expand the Taylor Library	Build a covered shelter/restrooms in Benson
Improve pedestrian safety on Lookout Drive	Recognize Historic Sites
Build indoor turf facility at Caswell Park	Build aquatic facility in Caswell Park

- 2. Variations exist among most favored projects by response method and activation of supporting groups for specific projects
- 3. Staff will begin collecting cost estimates for the projects and incorporate discussion of them into the budget process
- 4. The Brewing Ideas event well and provided a positive environment to listen to residents regarding their ideas about existing priorities of the city and future priorities they would like the organization to consider. Overall, an affirmation of the existing direction of the organization was received.

ATTACHMENT A



North Kato Ideas Questionnaire 2016

Your Feedback Is Needed!

This year North Mankato will prioritize several projects for the five-year capital improvement plan. Feedback from residents is requested to assist the City prioritize potential projects related to recreation, beautification, and pedestrian enhancements.

How Do I Participate?

To participate answer the questions below and return the survey to the utility drop boxes on Commerce Drive or at City Hall, 1001 Belgrade Avenue, by April 11th. Participants may also fill out the survey online at northkatoideas.com. Online responses will require a valid e-mail address.

What Is Most Important?

From the list of projects below choose SEVEN projects you believe are the most important and rank your responses using a score of 1-7 (1 being most important and 7 being least important).

Projects	Rank 1-7
Build a covered shelter and restroom in Benson Park	
Build a natural play area in Benson Park	
Build an informal educational amphitheater at Benson Park	
Improve outdoor hockey rink and warming house at Spring Lake Park	
Re-establish trail from Bluff park to Spring Lake park	
Improve pedestrian safety on Lookout Drive (From Lee Blvd to Marie Ln)	
Construct bridge crossing over pond in Benson Park	
Upgrade Spring Lake Park Swim Facility	
Construct restrooms in Spring Lake Park (south side of park near ball fields)	
Pedestrian improvements along Belgrade Avenue	
Installation of public art throughout the community	
Recognize historic sites	
Build ice arena at Caswell Park	
Build aquatic facility at Caswell Park	
Build indoor turf facility at Caswell Park	
Expand the Taylor Library	

Did We Miss The Next Great Project?

If we have missed a recreational, pedestrian, or beautification project you would like considered, please describe it below.

City Hall 1001 Belgrade Ave North Mankato, MN 56003 Website: northkatoideas.com Email: info@northkatoideas.com

Phone: (507) 625-4141

ATTACHMENT B

CATEGORY	IDEA
Athletic Facilities	Indoor Water Park/ Hotel
Athletic Facilities	Outdoor Water Park
Athletic Facilities	Build adult Rec Center near Caswell/Public School
Athletic Facilities	Facility to accommodate Lacrosse - fastest growing sport in MN
Athletic Facilities	
Athletic Facilities	Indoor Walking Track
	Build baseball diamond at Caswell Park
Athletic Facilities	More public soccer goals
Athletic Facilities	Splash pad
Athletic Facilities	More restroom facilities at Caswell. Lines are too long during state tournament and we hear from out of town people how nice fields are but restrooms are horrible. Girls don't have time to go between games and they are dirty.
Athletic Facilities	Build more parking at Caswell Park
Athletic Facilities	Build an indoor tennis facility! We have more than enough soccer fields. Let's consider other sports too!
Athletic Facilities	Absolutely! MSUs pool is old and outdated and six lanes is not enough to hold bigger invites (no comment needed on the west four lane pool). An 8-10 lane competition pool (with diving well) would allow Mankato West/East?, Mantas swim club, & the YMCA Marlins to host swim meets year round. USA meets that Mantas could host are three day meets that would bring revenue to the city through hotel/restaurant use. Regional, conference, and/or section meets could be held during the high school seasons, also bringing visitors to N mkto. Both the YMCA and pool at west high are only four lanes and are are dangerous for practice (10+ people per lane bumping into each other, losing reps because of waiting, and less time being coached)
Athletic Facilities	We would love to see the community back an aquatic facility. It is long overdue. Please let me know how we can help.
Athletic Facilities	Would love to see a family aquatic center similar to the ones in Faribault, Waseca & Gaylord built at Caswell.
Athletic Facilities	A pool this size would be a huge asset to the community. There are limited facilities in Southern Minnesota that can host events. North Mankato could draw people and events from all over the region
Athletic Facilities	I would like to propose North Mankato build a splash park. (example: http://www.stlouispark.org/neighborhood- parks/oak-hill-splash-pad.html) This would be a fantastic way to draw families from the greater Mankato area to North Mankato.
Athletic Facilities	include outdoor H2o park at aquatic facility- ball tournaments would draw weekend crowds also.
Athletic Facilities	ice arena much needed, our facilities currently are a disgrace for all the people that go there in a year!
Athletic Facilities	Indoor sports facility (partner with MAYBA & Mankato Basketball Association) there is a severe lack of court space/gym space!
Athletic Facilities	Combining some of the above into a community, a multi-use recreational facility would be attractive and usable by many- combining interests of many
Athletic Facilities	full rec center
Athletic Facilities	more parking areas at caswell park
Athletic Facilities	build ice arena at caswell park/ this would definitely be my priority. Our kids need their own decent ice for hockey.
Athletic Facilities	We have lived, worked, and raised our 5 children in North Mankato. Our kids have great memories of time spent in Wheeler and Spring Lake Parks, riding bikes on sidewalks and enjoying the pool. Times have changed for our grandchildren and at 70 years of age, i will always support any/all recreational facilities built for the youth of our city. the young families here are our future. as our children and youth population grow in North Mankato we must address their needs.
Athletic Facilities	Tournament level Little League Fields (4 Fields)
Athletic Facilities	Ice arena much needed, our facilities currently are a disgrace for all the people that go thru there in a year!
Athletic Facilities	Construct community center with basketball & volleyabll facilities
Beautification	Continue the beautiful flowers, plantings & sculptures.
Beautification	Build a wall/plant trees along pleasant view road so it is quieter and more eye appealing to people who live in that area.
Beautification	I would love to see beautification of entrances to city near exists. 4 way stop on Howard on LorRay is a huge safety issue. I believe a light would work better there.
Beautification	Remove all trees split down the middle by power lines. They look awful!
Beautification	More benches along Belgrade Ave & in Parks (so we "elderly" can sit a spell and catch our breath).
Beautification	Please make our community beautiful and put nice signs on parks and increase bike paths!
Beautification	Clean the trees blocking view on Lookout Drives overlook vehicles and pedestrians stop but have to walk up road to see view. Safety issue at times. Removal of trees would allow the lookout area to be used as it was officially intended.
Beautification Beautification	

0	
Beautification	Keep up the good work on the flower baskets!
Beautification	to maintaning and upkeep on the existing recreactional area around Spring Lake park and walking path to Hiníker Pond. There is always so much trash along path and sometimes dumped junk off bridge area. The trees are slowly being strangled by the vines that have trunks as big as small trees. These vines climb the trees makining them suseptible to
	disease and strangle them until they fall during high winds which city workers have to clean up.
Beautification	Anything to encourage, beautify any rivers edge property. St. Cloud is a prime example of great riverside usage.
Beautification	Hanging baskets on light poles in Spring Lake
Beautification	pleas "fix" the trees in lower north that were ruined by the trimming Nazis!
Community Events	Art or music festival at Benson Park.
Community Events	Could we support a small farmers market in the summer? (or do we already have one and I missed it?)
Community Events	love the sculpture tours, spring curb pick up, belgrade events, trails, parks, and especially tailor library. Love Lower North.
Community/Events	Get school children involved by starting annuals for park. divide up perennial & plant them at spring lake park. A day of learning.
Economic Development	Grocery store on hill
Economic Development	Coffee shop on Belgrade or Range
	A grocery store in North Mankato is needed and most cities have several. Even New Ulm (smaller than North Mankato) has three. It would be nice if the City would come up with a finance package to attract a grocery chain
Economic Development	to open in upper or lower North Mankato so we don't have to drive 14 miles round trip for each grocery store
	visit in Mankato. We have spent enough money on the trails to nowhere and we do not need anymore parks.
	Also, how about a post office in upper N. Mankato?
· · · · · · · · · · · · · · · · · · ·	Why can't businesses survive in upper North Mankato? I think we need to give businesses and new businesses a break for
Economic Development	some reason they don't seem to survive in upper North Mankato empty buildings & strip mall on commerce drive. Empty buildings are unattractive.
Law Enforcement	Step up law enforcement of laws pertaining to bicycles. At lease enforcee the laws already on the books
Law Enforcement	Open burning ban-can't keep windows open due to smoke (from fire pits) would - or - would of any kind in the city ideally.
Maintenance	enforce garbage, lawn upkeep of rental and owner occupied homes on 100 & 200 block of Wheeler Avenue.
Maintenance	Enforce the law that owners clear sidewalks of snow and ice, especially at corners.
Maintenance	Make rental property owners keep garbage cans out of sight.
Maintenance	Bring back fall curb-side clean-up!
Maintenance	renters with multiple vehicles parking on belgrade. When they have space behind their dwelling.
Maintenance	take care of current issues; snow removal; garbage pick-up; "clean-up" days in Fall & Spring.
Maintenance	Re-do heating system in Police Annex. Fix Vav-Boxes.
Other	Put name on this we want to know whose idea this was - back off. Taxes are too high Wages are too high upsentting cost
	for seniors and the poor
Other	Stop building Crap & raising taxes when you can't fix the roads and facilities we have
Other Other	Nothing!
Other	Are you kidding?!? None of the above are needed! All Fluff! Stop Spending!!! Enoughy - Enough - Enough Better Idea = reduce taxes. Goofy ridiculous. All waste of \$. Do not like Mankato:) Ugly
Other	NO NO NO Godzilla as "Ambassador" for us - put it @ children's museum NOT HERE
Other	To stop legaling stealing trough tax; should be firth priority for every city and county employee.
Other	we could have had some of these things if money wasn't wasted on the trail to Nowhere!
Other	pay more attention to senior citizen requests and less on sports activity, etc.
Other	City of No Mankato, it is nice to improve park and facility, but when your retired and are on a budget its tough when you
Other	raise property taxes. We seniors should get a tax break.
	It appears we could have done many of these projects with the money that was spent on the bike trail to no-where. Bike
	riders are very rude they wear headphones plugged into their ears with enables them to hear any thing else but traffic.
Other	They run stop signs stop lights, cut across traffic many things that auto drivers would be peckerd for, they should be
	licensed just as autos are also they should be insured just as autos have to be, we could go on & on but i'm sure others
Darke	feel the same way, thank you.
Parks Parks	Install bathrooms at Pleasant View Park Restrooms at all parks (even portable during spring/ summer/ fall)
Parks	Restrooms at Farmer S. Park
Parks	Improve playground equipment and add dog park to Northridge
Parks	Allow dogs in Spring Lake Park, Install posts with pick-up bags & disposal.
Parks	Swimming area at Benson Park.
Parks	Camping at Hiniker Pond
Parks	Plant trees on Benson Park Grounds.
Parks	Upgrade Bluff shelter area, equipment, grill, etc.
Parks	clean up trees and leaves in Bluff Park

T	
Parks	Build covered shelters and restrooms at Reserve Park.
Parks	Pickle Ball Courts in Lower North (not as windy).
Parks	Seasonal skating rink at Pleasant View Park
Parks	Lighted tennis courts at Spring Lake Park.
Parks	Restrooms at Benson Park
Parks	Upgrade Wallyn Park (toys for younger children)
Parks	More lighting in Benson Park
Parks	Improve Ice Skating and more warming house hours.
Parks	Too many geese at Spring Lake Park.
Parks	More trees at Benson Park
Parks	Tennis Courts at Caswell Park.
Parks	Improve Wheeler Park
Parks	(1) Build an actual playground for kids up to age 12+. There are no quality parks on the North side of Highway 14.
Parks	Improvements to Wailyn Park
Parks	New Playground equipment like more swings for age 5-15 years. Get rid of the OLD stuff.
Parks	Build restroom in Northridge Park. It was promised to us in the 1990's.
Parks	Add dog stations with bags. Not a dog friendly city.
Parks	fenced in playground for small or special needs children
Parks	Upgrade ball field at Walter S. Farm Park
Parks	Upgrade play equipment at Northridge park on Quail Roost- Very Unsafe!
Parks	ice Skating Rink at Northridge Park
Parks	Disc Golf at Benson Park
Parks	Make Spring Lake Park a bird sanctuary
Parks	More lights in Wheeler Park. There are too many dark sport where strange people linger.
Parks	Control sand bees in parks during July/August so we can use the playgrounds/ball fields we currently have.
	If building restrooms at several of the parks, consider building campsites for RV use. (Benson Park/Spring Lake) An
Parks	example would be what Springfield has done with a campground next to city park and aquatic facility. Frisbee golf
	considered at Benson Park or Spring Lake?
Parks	Update playground equipment for forest heights park, much of it is rusting.
	With The Reserve neighborhood growing quickly, it would be great to see more recreational options at the park. Volleyball
Parks	courts, tennis courts, etc. There are soccer fields, but those are rarely used, it would be nice if there was more out there
	for the neighborhood and those who go out there to use the park.
	Please consider putting new concrete down to make a full sized outdoor basketball court in King Arthur Park. We have
Parks	wanted this for years. Thank you for your consideration!
Parks	Frisbee Golf at Benson Park
Parks	move the benson park playground equipment to the area of the soccer fields so it would be used.
Parks	put a sliding hill at Benson.
Parks	Label the tree varieties at Bluff Park.
Parks	Bathroom shelter at North Ridge Park
Parks	Add restrooms at N kato parks. Maybe 1 park per year.
Parks	upgrade play ground covering from sand to park mulch (like at Walter S. Farm Park)
Parks	North Ridge Park Upgrade
I u k s	No wooden playghround equipment. Use "natural objects" - logs, boulder, trees, etc. Purchase Tschohl property and
Parks	create a natural park space. Mark the trail on Old Belgradce Avenue at the top of the hill so hikers/bikers can fee secure
TOTAS	that they are not trespassing on private property.
Parks	Outside the fenced area! Tables/chairs for adults to watch their children swimming
Parks	Our kids always enjoyed the trails from Bluff in upper North Mankato with kids in the neighborhood.
Parks	
Parks	Bathrooms in North Ridge Park Bathroom Shelter at Northridge Park!
) UI N3	Add restrooms at N. Mankato parks - maybe 1 park per year. Upgrade play ground covering from sand to park mulch (like
Parks	at Walter S. Farm Park)
	a sidewalk really should be put along LorRay Dr connecting up to the existing sidewalk that just kind of ends. More and
Pedestrian Safety	more people are walking, running, biking, etc on that road (to/from The Reserve) and it\\\'s just not safe.
Pedestrian Safety	Improve pedestrian safety along Lake Street North of Webster Avenue. Maybe trimming some of the brush would help.
Pedestrian Safety	Improve pedestrian safety on Judson Bottom Road.
Pedestrian Safety	Sidewalk on Countryside between Haughton and Howard!
	Improve lighting on residential streets (add more lights)
······································	
Pedestrian Safety	
······································	Make Belgrade traffic slower for pedestrians. Yes! Improve pedestrian safety on Lookout Drive.

Let's spread the benefits planned for athletic projects to more facilities for disabled & handidapped, seniors & responding to the programs with the programs on things for North Manksto citizens who are not happy about building an arthetic mecca for Manksto. Any accommodations for silent citizens would be appreciated. Creating a community parties connected to trail system would be good. With all the baseball tournaments it seems that we under utilize tourism for people that are at these tournaments! What a great time to promote our City. We also miss this area to be used in the "off season" whete months. (Caswell Park Area) Promotion Lived there rise \$977 - Raised five lids). Don't even how where Basenon Park is located! Streets Close parking lot entrance on Belgrade to the VPW. It is a heard? Streets Close parking lot entrance on Belgrade to the VPW. It is a heard? Streets Fix Commerce Drive, It's a disaster. New black top, new stiffly poles, trees on boulevard. In recent years we've seen poor quality concrete work is it no perputually construction company? Sidewalks will have high and low areas of approx. 1/2" and in between addewalk and curb. It's all over new areas in Manksto and some areas of North Manksto. It seems to be poor workmanshord. Streets Fix alley between Belgrade and Park Ave Streets Fix alley between Belgrade and Park Ave Streets Fix alley between Belgrade and Park Ave Streets Fix all on the Taylor Library is seems to be accoming as sort of community center - a good thing. Taylor Library Expand Taylor Library and work with other libraries. Fix prior Library Bayen Taylor Library Have more evening hours at Taylor Library Taylor Library Have more evening hours at Taylor Library Taylor Library Have more evening hours at Taylor Library Taylor Library Have more evening hours at Taylor Library Taylor Library Have more evening hours at Taylor Library Taylor Library Ave destrain, biking bridge from Dakstot Abdoovs. Fix all Connect the new trail running along HWY 14 fro	Programs	Spend this money on support/programs for the mentally ill.
kids. Focus on things for North Mankato citizens who are not happy about building an athletic merce for Mankato. Any accommodates for silent citizens would be appreciated. Programs Creating a community garden connected to trail systems would be appead. With all the baseball tournaments it seems that we under utilize tourism for people that are at these tournaments What a great time to promote our City. We also miss that area to be used in the "Off season" whiter months. (Caswell Park Area) Promotion Lived hare since \$977 - Raised five lids. Don't even know where Banson Park is located! Streets Commerce and James Drive (East of Lor Ray) are petting bod. Streets Commerce and James Drive (East of Lor Ray) are petting bod. Streets Fix Commerce Drive. It is a distant. New black hor, new wtillty obles, trees on boulevand. In recent years we've seen poor quality concrete work. Is it non-particular community and and low areas of approx. 127 and in between slewarks and curb. It's all over new areas in Mankato and some areas of North Mankato. It seems to be poor workmanchip. Streets Streets Why don't we fix our streets of all the port holes? Maintain What we currently have! Fix alley between Belgrade and Park Ave Streets Streets Streets Streets Fix alley between Belgrade and and speed. Streets Fix alley between Belgrade and and speed. Streets Fix alley between Belgrade and appead. Streets Fix alley between Belgrade and and speed. Streets Fix alley between Belgrade and speed.	riogiantis	
accommodations for silent citizens would be appreciated. Cresting a community garden connected to trail system would be good. With all the baseball tourraments it seems that we under utilize tourism for people that are at those tournaments! What a great time to promote our City. We also miss this area to be used in the "off season" whiter months. (Caswell Park Area) Promotion Lived here sine 1977 - Raided Rekts. Don't seem know where Bason Park is located! Streets Close parting bot entrance on Belgrade to the VPPV. It is a harror! Streets Commerce and sames Drive (East of Lor Rey) are getting Bad. Promotion In recent years we've seen poor quality concrete work. It is one particular construction company? Sidewalfs will have high and low areas of apports. 12° a disaster. New black-top, new utility poles, trees on boulevard. In recent years we've seen poor quality concrete work. It is one particular construction company? Sidewalfs will have high and low areas of apports. 12° and in between sidewalk and curb. It is one particular construction company? Sidewalfs will have high and low areas of some particular construction company? Sidewalfs will have high and low areas of some particular construction company? Sidewalfs will have high and low areas of some particular construction company? Sidewalfs will have high and low areas of some particular construction company? Sidewalfs will have high and low areas of some particular company? Sidewalfs will have high and low areas of some particular company? Sidewalfs will have high and low areas of some particular company? Sidewalfs will have high and low areas of some particular company? Sidewalfs will have high and low areas of some particular company? Sidewalfs will have high and low areas of some particular company? Sidewalfs will have high and low areas of some particular company? Sidewalfs will have high and low areas of some particular company? Sidewalfs will have high and low areas of some particular company. Sidewalfs will have high and low areas of some p	Drograms	
Programs Creating a community garden connected to trail system would be good. With all the baseball tournaments it seems that we under utilize tourism for people that are at these tournaments! What a great time to promote our Cify. We also mist bis area to be used in the "off season" winter months. (Caswell Park Area) formation. Lived here since 1977 - Raised five lists, Don't seven know where Berson Park is located! Streets Closes parking (of entrance on the light and to the WYM. It is a hazard?) Streets Commerce and James Drive (East of Lor Ray) are getting bad. Streets Fix. Commerce Prof. et it's adiasets. New black top, new utility poles, trees on boulevard. In recent years we've seen poor quality concrete work is for one particular construction company? Sidewalls will have high and low arcsos of applice. 217 and in between chey price will all the post of North Maintato. It seems to be poor workmanship. Streets Fix alley between belgrade to the Grant Area Streets Why don't we fix our streets of all the port foles? Maintain What we currently have! Streets Desarch is a man hole covers Streets Gecrass helgrade traffic, numbers and speed. Streets Fix alley between belgrade brant Are Fix alley between belgrade brant Are Fix alley between belgrade brant Are Fixed Utbray Fixed Utbray Fixed Utbray Fixed Tibray Hose more evening hours at Taylor Library Fixed Libray Hose more evening hours at Taylor Library Fixed Libray Hose more evening hours at Taylor Library Fixed Libray Hose more evening hours at Taylor Library Fixed Libray Hose more evening hours at Spring Libra Park. Fixed Bill traffic and Canading may be the Community center a good thing. Fixed Libray Hose more evening hours at Taylor Library Fixed Libray Hose more evening hours at Spring Libra Park. Fixed Bill traffic and Canading may be the Community center a good thing. Fixed Libray Hose more evening hours at Spring Libra Park. Fixed Bill traffic and Canading Tibray Hose more evening hours at Taylor Library Fixed Libray Hose more evening hours at T	riogiailis	
With all the basehalt tournaments it seems that we under utilize tourism for people that are at these tournaments! What a greak time to promote our City, We also miss this area to be used in the "off season" winter months. (Caswell Park Area) Promotion Lived here sized 1977 - Based the kilds. Dear teven know where Beason Park is located! Streets Commerce and James Drive (East of or Rep) are petiting bad. Streets Commerce and James Drive (East of or Rep) are petiting bad. Streets Fix Commerce Other. It's a disaster, New black top, new utility poles, trees on boulevard. In recent years we've seen poor quality concrete work is it one particular construction company? Sidewalks will have high and low rease of dapprox. 172" and in between idewalk and curb. It's all over new areas in Mankato and some areas of North Mankato. It is seems to be poor workmanship. Streets Fix alloy between Delgrade and Park Ave Streets Why don't we fix our streets of all the pot holes? Maintain What we currently have! Streets Desser decrease begrade traffic, numbers and speed. Streets Desser decrease begrade traffic, numbers and speed. Streets Desser decrease begrade traffic, numbers and speed. Streets Desser de Haybor Ulbran' y is seems to be becoming a sort of community center - a good thing. Taylor Library Expand Taylor Library and work with other libraries. Expand Taylor Library Nave more evening hours at Laylor library Trails Bike trails, tent camping, water fountians on Judson Bottom Road. Mel markers on existing trails Gonnect new 14 trail to Salatah ii. Red Jacket trails. Trails Dedestrian/ bitting bridge connecting bottom of Lookout Drive/Lee Blvd with Sibley Park Path over the river. Trails Pedestrian and bridge from Dakota Meadows. Trails Pedestrian and servery or the Mankato area for exercise and pure enjoyment push bicycline promotion the HAVY 14 bridge from Dakota Meadows. Trails Pe	Programo	······································
Promotion a great time to promote our City. We also miss this area to be used in the "off season" winter months. (Caswell Park Area) Dived here since 1977- Raised five kids. Don't even know where Benson Park is located streets Commerce and James Drive (East of 1 or Ray) are getting bad. Streets Commerce and James Drive (East of 1 or Ray) are getting bad. Streets Fix Commerce or Prove. It's a disaster. New block-top, new utility poles, trees on bouleward. In recent years we've seen poor quality concrete work. Is I one particular construction company? Sidewalks will have high and low are ross of approx. 1/2 and in between disdewalk and curb. It's all over new areas in Mankato and some areas of North Mankato. It seems to be poor workmanship. Streets Fix alley between Belgrade and Park Ave Streets Why don't we fix our streets of all the port boles? Maintain What we currently have! Streets General Belgrade traffic, numbers and speed. Streets General Belgrade traffic, numbers and speed. Streets Fix alley between Belgrade traffic, numbers and speed. Streets Fix alley between Belgrade traffic, numbers and speed. Streets Fix alley between Belgrade traffic, numbers and speed. Streets Fix alley between Belgrade traffic, numbers and speed. Streets Fix alley between Belgrade traffic, numbers and speed. Streets Fix alley between Belgrade traffic pumbers and speed. Streets Fix alley between Belgrade traffic pumbers and speed. Streets Fix alley between Belgrade traffic pumbers and speed. Streets Fix alley between Belgrade traffic pumbers and speed. Streets Fix alley between Belgrade traffic pumbers and speed. Streets Fix alley between Belgrade traffic pumbers and speed. Streets Fix alley between Belgrade traffic pumbers.	riogranis	Creating a continuinty garden connected to trail system would be good.
Streets Close parking lot entrance on Belgade to the VFW. It is a hazard! Streets Commerce Drive. It's a disaster. New black-top, new utility poles, trees on houlevard. In recent years we've seen poor quality concrete work. Is it one particular construction company? Sidewalks will have high and low areas of approx. It's and in between sidewalk and curb. It's all over new areas in Mankato and some areas of North Mankato, it seems to be poor workmanship. Streets Fra alley between Begrade and Park Ave. Fra alley between Begrade and Park Ave. Streets Why don't we fix our streets of all the port holes? Maintain What we currently have! Streets Why don't we fix our streets of all the port holes? Maintain What we currently have! Streets decrease belgrade traffic, numbers and speed. Streets Please fix all man hale covers Streets Area of the Taylor Ulbrary is tseems to be becoming a sort of community center - a good thing. Taylor Library Expand Taylor Library and work with other libraries. Faylor Library Expand Taylor Library and work with other libraries. Taylor Library Have more evening hours at Taylor Library. Taylor Library Have more evening hours at Taylor Library. Taylor Library Have more evening hours at Taylor Library. Taylor Library Have more evening hours at Taylor Library. Taylor Library Have more evening hours at Taylor Library. Taylor Library Have more evening hours at Taylor Library. Taylor Library Have more evening hours at Taylor Library. Taylor Library Have more evening hours at Taylor Library. Taylor Library Have more evening hours at Taylor Library. Taylor Library Have more evening hours at Taylor Library. Taylor Library Have more evening hours at Taylor Library. Taylor Library Have more evening hours at Taylor Library. Taylor Library Have more evening hours at Taylor Library. Taylor Library Have more evening hours at Taylor Library. Taylor Library Have more evening hours at Taylor Library. Taylor Library Have more evening hours at Taylor Library. Taylor Library Have more ev	Promotion	With all the baseball tournaments it seems that we under utilize tourism for people that are at these tournaments! What a great time to promote our City. We also miss this area to be used in the "off season" winter months. (Caswell Park Area).
Streets Commerce and ames Drive (East of Lor Ray) are getting bod. Streets Fix Commerce Drive. It's a disasten. New black-top, new utility poles, trees on houleward. In recent years we've seen poor quality concrete work. Is it one particular construction company? Sidewalks will have high and low areas of approx. 1/2" and in between sidewalk and curb. It's all over new areas in Mankato and some areas of North Manhato. It seems to be poor workmanship. Streets Fix alley between Belgrade and Park Ave Streets Why don't we fix our streets of all the pot holes? Maintain What we currently have! Streets Please fix all man hole covers Streets Please fix all man hole covers Streets Fix alley between Belgrade and Park Ave Streets Fix alley and the Taylor Library and speed. Streets Fix alley and the Taylor Library and speed. Streets Fix alley and the Taylor Library and speed and the Taylor Library and the Taylor Library have more evening hours at taylor library. Taylor Library have more evening hours at taylor library Taylor Library have more evening hours at taylor library. Taylor Library have more evening hours at taylor library Taylor Library have more evening hours at taylor library. Taylor Library have more evening hours at taylor library. Taylor Library have more evening hours at taylor library. Taylor Library have more evening hours at taylor library. Taylor Library have more evening hours at taylor library. Taylor Library have more evening hours at taylor library. Taylor Library have evening hours at taylor library. Taylor Library have evening hours at taylor library. Taylor Library have evening hours at taylo	Promotion	Lived here since 1977 - Raised five kids. Don't even know where Benson Park is located!
Streets Fix Commerce Drive. It's a disaster. New black-top, new utility poles, trees on boulevard. In recent years we've see proor quality concrete work. Is in open proficular control on panicular panic	Streets	Close parking lot entrance on Belgrade to the VFW. It is a hazard!
In recent years we've seen poor quality concrete work is it one particular construction company? Sidewalks will have high sand low areas of approx. 12" and in between sidewalk and curb. It's all over new areas in Mankato and some areas of North Mankato. It seems to be poor workmanship. Streets Fix alley between Belgrade and Park Ave Streets Why don't we fix our streets of all the pot holes? Maintain What we currently have! Streets Please fix all man hole covers Streets Please fix all man hole covers Streets Please fix all man hole covers Streets Fix alley between Belgrade and Park Ave Streets Fix alley between Belgrade & Park Ave Streets Fix alley between Belgrade & Park Ave Taylor Library Expand the Taylor Library and work with other libraries. Taylor Library Have more evening hours at Taylor Library Taylor Library Have more evening hours at Taylor Library Taylor Library Have more evening hours at Taylor Library Taylor Library Have more evening hours at Taylor Library Taylor Library Have more evening hours at Taylor Library Taylor Library Have more evening hours at Taylor Library Taylor Library Have more evening hours at Taylor Library Taylor Library Have more evening hours at Taylor Library Taylor Library Have more evening hours at Taylor Library Taylor Library Have more evening hours at Taylor Library Taylor Library Have more evening hours at Taylor Library Taylor Library Have more evening hours at Taylor Library Taylor Library Bilk teralis, tent camping, water fountains on Judson Bottom Road. Trails Connect new 14 trail to Salatah & Real Jacket trails. Trails Connect new 14 trail to Salatah & Real Jacket trails. Trails (4) Connect the new trail running along HWY 14 from Lor Ray to lower north across HWY 169 to connect with river trail. Trails Pedestrian, biking bridge connecting bottom of Lookout Drive/Lee Bild with Sibley Park Path over the river. Trails Pedestrian safety on to fix Drive bankato area for exercise and pure enjoyment. push bicycle up "trail from SPRING LAKE PARK	Streets	Commerce and James Drive (East of Lor Ray) are getting bad.
Streets and low areas of approx. 1/2" and in between sidewalk and curb. It's all over new areas in Mankato and some areas of North Mankato. It is east to be poor workmanship. Streets Fix alley between Beigrade and Park Ave Streets Why don't wit fo sour streets of all the pot holes? Maintain What we currently have! Streets Why don't we focus streets of all the pot holes? Maintain What we currently have! Streets decrease belgrade traffic, numbers and speed. Streets decrease belgrade traffic, numbers and speed. Streets Fix alley between Beigrade & Park Ave Paylor Library Expand Taylor Library and work with other libraries. Taylor Library Expand Taylor Library and work with other libraries. Taylor Library Have more evening hours at Taylor Library Taylor Library Have more evening hours at taylor library Taylor Library Have more evening hours at taylor library Trails Bike trails, tent camping, water fountains on Judson Bottom Road. Trails Mille markers on existing trails Trails Connect new 14 trails to Sakatah & Red Jacket trails. Trails Fix cracked path at Spring Lake Park. Trails Pedestrian/ biking bridge connecting bottom of Lookout Drive/Lee Blud with Sibley Park Path over the river. Trails Pedestrian biking bridge connecting bottom of Lookout Drive/Lee Blud with Sibley Park Path over the river. Trails Resurface path around Spring Lake Park. Trails Pedestrian safety on Lor Ray Drive between Howard Drive and Commerce. There are plenty of children walking home on the HWY 14 bridge from Dakota Meadows. Trails Pedestrian safety on Lor Ray Drive between Howard Drive and Commerce. There are plenty of children walking home on the HWY 14 bridge from Dakota Meadows. Trails Pedestrian safety on Lor Ray Drive Detween Howard Drive and Commerce. There are plenty of children walking home on the HWY 14 bridge from Dako	Streets	Fix Commerce Drive. It's a disaster. New black-top, new utility poles, trees on boulevard.
North Mankato Li seems to be poor workmanship. Streets Fix alley between Belgrade and Park Ave Streets Why don't we fix our streets of all the pot holes? Maintain What we currently have! Streets Please fix all man hole covers Streets decrease belgrade troffic, numbers and speed. Streets Fix alley between Belgrade & Park Ave Taylor Library Expand Taylor Library and work with other libraries. Taylor Library Expand the Taylor Library and work with other libraries. Taylor Library Expand the Taylor Library at seems to be becoming a sort of community center - a good thing. Taylor Library Have more evening hours at Taylor Library Taylor Library Have more evening hours at Taylor Library Taylor Library Have more evening hours at Taylor Library Taylor Library Have more evening hours at Laylor library Taylor Library Have more evening hours at Laylor library Taylor Library Have more evening hours at Laylor library Taylor Library Have more evening hours at Laylor library Taylor Library Have more evening hours at Laylor library Taylor Library Have more evening hours at Laylor library Taylor Library Have more evening hours at Laylor library Taylor Library Have more evening hours at Laylor library Taylor Library Have more evening hours at Laylor library Taylor Library Have more evening hours at Laylor library Taylor Library Have more evening hours at Laylor library Taylor Library Taylor Library Taylor Library Taylor Library Taylor Library All Connect new 14 trail to Sakatan & Red Jacket trails. Trails Pedestrian by Expanding trails Pedestrian piking bridge connecting bottom of Lookout Drive/Lee Blvd with Sibley Park Park over the river. Trails Pedestrian safety on Lor Ray Drive between Howard Drive and Commerce. There are plenty of children walking home on the HWY 14 bridge from Dakott Meadows. Trails Pedestrian safety on Lor Ray Drive between Howard Drive and Commerce. There are plenty of children walking home on the HWY 14 bridge from Dakott Meadows. Trails Pedestrian safety on Lor Ray Dr		In recent years we've seen poor quality concrete work. Is it one particular construction company? Sidewalks will have high
Streets Fix alley between Belgrade and Park Ave Streets Why don't we fix our streets of all the pot holes? Maintain What we currently have! Streets Please fix all man hole covers Streets Decrease belgrade traffic, numbers and speed. Streets Dix alley between Belgrade & Park Ave Taylor Library Expand Taylor Library and work with other libraries. Taylor Library Expand Taylor Library and work with other libraries. Taylor Library Expand Taylor Library and work with other libraries. Taylor Library Have more evening hours at Taylor Library. Taylor Library Have more evening hours at Taylor Library. Taylor Library Have more evening hours at Taylor Library. Taylor Library Have more evening hours at Taylor Library. Taylor Library Have more evening hours at Taylor Library. Taylor Library Have more evening hours at Taylor Library. Taylor Library Have more evening hours at Taylor Library. Taylor Library Have more evening hours at Taylor Library. Taylor Library Have more evening hours at Taylor Library. Taylor Library Have more evening hours at Taylor Library. Taylor Library Have more evening hours at Taylor Library. Taylor Library Have more evening hours at Taylor Library. Taylor Library Have more evening hours at Taylor Library. Trails Connect the new trail running along HWY 14 from Lor Ray to lower north across HWY 169 to connect with river trail. Trails Pedestrian' bitting bridge connecting bottom of Lookout Drive/Lee Blvd with Sibley Park Park over the river. Trails Pedestrian safety on Lor Ray Drive between Howard Drive and Commerce. There are plenty of children walking home on the HWY 14 bridge from Dakota Meadows. Trails Pedestrian safety on Lor Ray Drive between Howard Drive and Commerce. There are plenty of children walking home on the HWY 14 bridge from Dakota Meadows. Trails Promotin and Separation of the Mankato area for exercise and pure enjoyment push bicycle up "trail from SPRING LAKE PARK to BLUFF PARK" ride loop a round Bluff Park (check out Culvers?) COAST downhill on new pa	Streets	and low areas of approx. 1/2" and in between sidewalk and curb. It's all over new areas in Mankato and some areas of
Streets Please fix all man hole covers Streets Phalley between Belgrade & Park Ave Expand Taylor Library Expand the Taylor Library and work with other libraries. Taylor Library Expand the Taylor Library and work with other libraries. Taylor Library Have more evening hours at Taylor Library Taylor Library Have more evening hours at Taylor Library Taylor Library Have more evening hours at Taylor Library Taylor Library Have more evening hours at Taylor Library Taylor Library Have more evening hours at Taylor Library		North Mankato. It seems to be poor workmanship.
Streets decrease belgrade traffic, numbers and speed. Streets decrease belgrade traffic, numbers and speed. Streets Fix alley between Belgrade & Park Ave Taylor Library Expand Taylor Library and work with other libraries. Taylor Library Expand Taylor Library and work with other libraries. Taylor Library Have more evening hours at Taylor Library Taylor Library Have more evening hours at Taylor Library Trails Bike trails, tent camping, water fountains on Judson Bottom Road. Trails Mille markers on existing trails Connect new 14 trail to Sakatah & Red Jacket trails. Trails Gonnect new 14 trail to Sakatah & Red Jacket trails. Trails Fix cracked path at Spring Lake Park. (4) Connect the new trail running along HWY 14 from Lor Ray to lower north across HWY 169 to connect with river trail. Trails Pedestrian/ biking bridge connecting bottom of Lookout Drive/Lee Blvd with Sibley Park Path over the river. Trails Resurface path around Spring Lake Park. Pedestrian safety on Lee Blvd Hill, Barriers. Most unique bicycling loop in the Mankato area for exercise and pure enjoyment push bicycle up "trail from SPRING trails LAKE PARK to BLUFF PARK" ride loop around Bluff Park (check out Culvers?) COAST downhill on new paved TRAIL to Lake Street ride boy around Bluff Park (check out Culvers?) COAST downhill on new paved TRAIL to Lake Street rollow trail along Hinker pond to Spring Lake Park take a break here. Trails Pedestrian improvements along Lake Street (by Hinker pond) by where new walking path leads to. Trails Pedestrian improvements along Lake Street (by Hinker pond) by where new walking path leads to. Trails Promotion and beautification of Rex Macbeth Trail Trails Duild a bridge over the Minnesota River for biking or pedestrian use to connect up with the trails along the East side of the River. construct bridge so	Streets	Fix alley between Belgrade and Park Ave
Streets decrease belgrade traffic, numbers and speed. Streets Fix alley between Belgrade & Park Ave Taylor Library Expand Taylor Library and work with other libraries. Taylor Library Expand the Taylor Library and work with other libraries. Taylor Library Have more evening hours at Taylor Library Taylor Library have more evening hours at Taylor Library Taylor Library have more evening hours at Taylor library Trails Bike trails, tent camping, water fountains on Judson Bottom Road. Trails Mile markers on existing trails Connect new 14 trail to Sakatah & Red Jacket trails. Trails Connect new 14 trail to Sakatah & Red Jacket trails. Trails Fix cracked path at Spring Lake Park Trails Pedestrian/ biking bridge connecting bottom of Lookout Drive/Lee Blvd with Sibley Park Path over the river. Trails Pedestrian/ biking bridge connecting bottom of Lookout Drive/Lee Blvd with Sibley Park Path over the river. Trails Pedestrian satiety on Lor Ray Drive between Howard Drive and Commerce. There are plenty of children walking home on the HWY 14 bridge from Dakota Meadows. Trails Pedestrian satiety on Lor Bay Drive between Howard Drive and Commerce. There are plenty of children walking home on the HWY 14 bridge from Dakota Meadows. Trails Pedestrian satiety on Lor Bay Drive between Howard Drive and Commerce. There are plenty of children walking home on the HWY 14 bridge from Dakota Meadows. Trails Pedestrian satiety on Lee Blvd Hill, Barriers. Most unique bicycling loop in the Mankato area for exercise and pure enjoyment push bicycle up "trail from SPRING LAKE PARK to BLUFF PARK" ride loop around Bluff Park (check out Culvers?) COAST downhill on new paved TRAIL to Lake Street follow trail along Hinker pond 10 Spring Lake Park Lische a break there. Trails Pedestrian improvements along Lake Street (by Hiniker pond) by where new walking path leads to. We need bike access going up Lookout Drive! The Highway 14 trail is far too far out of the way for a bike commuting trip to west upper north. Trails Prom	Streets	Why don't we fix our streets of all the pot holes? Maintain What we currently have!
Streets Fix alley between Belgrade & Park Ave Taylor Library Expand Taylor Library and work with other libraries. Taylor Library Expand Taylor Library - It seems to be becoming a sort of community center - a good thing. Taylor Library Have more evening hours at Taylor Library Taylor Library Have more evening hours at Taylor Library Taylor Library Have more evening hours at Taylor Library Trails Bike trails, tent camping, water fountains on Judson Bottom Road. Trails Mile markers on existing trails Trails Connect new 14 trail to Sakatah & Red Jacket trails. Trails Fix cracked pash at Spring Lake Park Trails Fix cracked pash at Spring Lake Park Trails Pedestrian / Biking bridge connecting bottom of Lookout Drive/Lee Blvd with Sibley Park Path over the river rural. Trails Pedestrian/ biking bridge connecting bottom of Lookout Drive/Lee Blvd with Sibley Park Path over the river rural. Trails Resurface path around Spring Lake Park Trails Resurface path around Spring Lake Park Trails Pedestrian safety on Lor Ray Drive between Howard Drive and Commerce. There are plenty of children walking home on the HWY 14 bridge from Dakota Meadows. Trails Pedestrian safety on Lor Ray Drive between Howard Drive and Commerce. There are plenty of children walking home on the HWY 14 bridge from Dakota Meadows. Trails Pedestrian safety on Lee Blvd Hill, Barriers. Most unique bicycling loop in the Mankato area for exercise and pure enjoyment push bicycle up "trail from SPRING LAKE PARK to BLUF PARK" iride loop around Bluff Park (check out Culvers?) COAST downhill on new paved TRAIL to Lake Street follow trail along Hiniker pond to Spring Lake Park Lake a break there. Trails Pedestrian improvements along Lake Street (by Hiniker pond) by where new walking path leads to. Trails Promotion and beautification of Rex Macheth Trail Trails Promotion and beautification of Rex Macheth Trail Trails Promotion and beautification of Rex Macheth Trail Trails No More \$8	Streets	Please fix all man hole covers
Taylor Library Expand Taylor Library and work with other libraries. Taylor Library Expand the Taylor Library - it seems to be becoming a sort of community center - a good thing. Taylor Library Have more evening hours at Taylor Library Taylor Library have more evening hours at Taylor Library Trails Bike trails, tent camping, water fountains on Judson Bottom Road. Trails Mile markers on existing trails Fix cracked path at 15 pring Lake Park Trails (4) Connect new 14 trail to Sakatah & Red Jacket trails. Trails Fix cracked path at 15 pring Lake Park Trails (4) Connect the new trail running along HWY 14 from Lor Ray to lower north across HWY 169 to connect with river trail. Trails Pedestrian/ biking bridge connecting bottom of Lookout Drive/Lee Blvd with Sibley Park Path over the river. Trails Resurface path around Spring Lake Park. Trails Resurface path around Spring Lake Park. Trails Pedestrian safety on Lor Ray Drive between Howard Drive and Commerce. There are plenty of children walking home on the HWY 14 bridge from Dakots Meadows. Trails Pedestrian safety on Lee Blvd Hill, Barriers. Most unique bicycling loop in the Mankato area for exercise and pure enjowment push bicycle up "trail from SPRING LAKE PARK to BLUFF PARK" ride loop around Bluff Park (check out Culvers?) COAST downhill on new paved TRAIL to Lake Street follow trail along Hiniker pond to Spring Lake Park take a break there. Trails Pedestrian improvements along Lake Street (by Hiniker pond) by where new walking path leads to. We need blike access going up Lookout Drive/IT The Highway 14 trail is far too far out of the way for a bike commuting trip to west upper north. Trails Pedestrian bridge from Monroe Ave to Riverfront Park in Mankato. Trails Provide trail signs & lane markings from bottom of Hwy 14 trail along Lake St. & Lind St to North River Trail along the dike Trails Provide trail signs & lane markings from bottom of Hwy 14 trail along Lake St. & Lind St to North River Trail along the East side of the Ri	Streets	decrease belgrade traffic, numbers and speed.
Taylor Library Have more evening hours at Taylor Library Taylor Library Have more evening hours at Taylor Library Trails Bike trails, tent camping, water fountains on Judson Bottom Road. Trails Connect new 14 trail to Sakatah & Red Jacket trails. Trails Fix cracked path at Spring, Lake Park Trails (4) Connect the new trail running along HWY 14 from Lor Ray to lower north across HWY 169 to connect with river trail. Trails Pedestrian/ biking bridge connecting bottom of Lookout Drive/Lee Blvd with Sibley Park Path over the river. Trails Pedestrian/ biking bridge connecting bottom of Lookout Drive/Lee Blvd with Sibley Park Path over the river. Trails Resurface path around Spring, Lake Park. Trails Pedestrian safety on Lor Ray Drive between Howard Drive and Commerce. There are plenty of children walking home on the HWY 14 bridge from Dakota Meadows. Trails Pedestrian safety on Lor Ray Drive between Howard Drive and Commerce. There are plenty of children walking home on the HWY 14 bridge from Dakota Meadows. Trails Most unique bicycling loop in the Mankato area for exercise and pure enjoyment push bicycle up "trail from SPRING LAKE PARK to BLUFF PARK" ride loop around Bluff Park (check out Culvers?) COAST downhill on new paved TRAIL to Lake Street. follow trail along Hiniker pond to Spring Lake Park take a break there. Trails Pedestrian improvements along Lake Street (by Hiniker pond) by where new walking path leads to. We need bike access going up Lookout Drive!! The Highway 14 trail is far too far out of the way for a bike commuting trip to west upper north. Trails Provide trail signs & lane markings from bottom of Hwy 14 trail along Lake St & Lind St to North River Trail along the dike Trails Promotion and beautification of Rex Macbeth Trail Primits No More \$80,000 bicycle trails!! No work speed to the Minnesota River for biking o	Streets	Fix alley between Belgrade & Park Ave
Taylor Library Have more evening hours at Taylor Library Taylor Library Have more evening hours at Taylor Library Trails Bike trails, tent camping, water fountains on Judson Bottom Road. Trails Connect new 14 trails Sakata ha Red Jacket trails. Trails Connect new 14 trails Coshata ha Red Jacket trails. Trails Fix cracked path at Spring Lake Park Trails (4) Connect the new trail running along HWY 14 from Lor Ray to lower north across HWY 169 to connect with river trail. Trails Pedestrian/ biking bridge connecting bottom of Lookout Drive/Lee Blvd with Sibley Park Path over the river. Trails Pedestrian safety on Lor Ray Drive between Howard Drive and Commerce. There are plenty of children walking home on the HWY 14 bridge from Daksta Meadows. Trails Pedestrian safety on Lee Blvd Hill, Barriers. Most unique bicycling loop in the Mankato area for exercise and pure enjoyment push bicycle up "trail from SPRING LAKE PARK to BLUF PARK" ride loop around Bluff Park (check out Culvers?) COAST downhill on new paved TRAIL to Lake Street follow trail along Hiniker pond to Spring Lake Park take a break there. Trails Pedestrian improvements along Lake Street (by Hiniker pond) by where new walking path leads to. We need blike access going up Lookout Drive!! The Highway 14 trail is far too far out of the way for a bike commuting trip to west upper north. Trails Pedestrian bridge from Monroe Ave to Riverfront Park in Mankato. Trails Build pedestrian bridge from Monroe Ave to Riverfront Park in Mankato. Trails Promotion and beautification of Rex Macbeth Trail Trails No More \$80,000 bicycle trails!! Trails Promotion and beautification of Rex Macbeth Trail Trails No More \$80,000 bicycle trails!! Trails Howe are the solution of the Rex Macbeth Trail Trails	Taylor Library	Expand Taylor Library and work with other libraries.
Trails Bike trails, tent camping, water fountains on Judson Bottom Road. Trails Oconnect new 14 trail to Sakatain & Red Jacket trails. Trails Connect new 14 trail to Sakatain & Red Jacket trails. Trails Connect new 14 trail to Sakatain & Red Jacket trails. Trails Connect new 14 trail to Sakatain & Red Jacket trails. Trails (4) Connect the new trail running along HWY 14 from Lor Ray to lower north across HWY 169 to connect with river trail. Trails Pedestrian/ biking bridge connecting bottom of Lookout Drive/Lee Blvd with Sibley Park Path over the river. Trails Resurface path around Spring Lake Park. Pedestrian safety on Lor Ray Drive between Howard Drive and Commerce. There are plenty of children walking home on the HWY 14 bridge from Dakota Meadows. Trails Pedestrian safety on Lor Ray Drive between Howard Drive and Commerce. There are plenty of children walking home on the HWY 14 bridge from Dakota Meadows. Trails Pedestrian safety on Lee Blvd Hill, Barriers. Most unique bicycling loop in the Mankato area for exercise and pure enjoyment push bicycle up "trail from SPRING LAKE PARK to BLUFF PARK" ride loop around Bluff Park (check out Culvers?) COAST downhill on new paved TRAIL to Lake Street follow trail along Hiniker pond to Spring Lake Park (ake a break there. Trails Pedestrian improvements along Lake Street (by Hiniker pond) by where new walking path leads to. We need blke access going up Lookout Drive!! The Highway 14 trail is far too far out of the way for a bike commuting trip to west upper north. Trails Build pedestrian bridge from Monroe Ave to Riverfront Park in Mankato. Trails Promotion and beautification of Rex Macheth Trail Trails Promotion and beautification of Rex Macheth Trail Trails Within true city we only have two walkways to hilltop, (Lee & Hwy14) No More \$80,000 bicycle trails!! No More \$80	Taylor Library	Expand the Taylor Library - it seems to be becoming a sort of community center - a good thing.
Trails Bike trails, tent camping, water fountains on Judson Bottom Road. Trails Mile markers on existing trails Connect new 14 trail to Sakatah & Red Jacket trails. Trails (4) Connect new 14 trail to Sakatah & Red Jacket trails. Trails (4) Connect men that Spring Lake Park Trails (4) Connect the new trail running along HWY 14 from Lor Ray to lower north across HWY 169 to connect with river trail. Trails Pedestrian biking bridge connecting bottom of Lookout Drive/Lee Blvd with Sibley Park Path over the river. Trails Resurface path around Spring Lake Park. Pedestrian safety on Lor Ray Drive between Howard Drive and Commerce. There are plenty of children walking home on the HWY 14 bridge from Dakots Meadows. Trails Pedestrian safety on Loe Blvd Hill, Barriers. Most unique bicycling loop in the Mankato area for exercise and pure enjoyment push bicycle up "trail from SPRING LAKE PARK to BLUFF PARK" ride loop around Bluff Park (check out Culvers?) COAST downhill on new paved TRAIL to Lake Street. follow trail along Hiniker pond to Spring Lake Park Lake a break there. Trails Pedestrian improvements along Lake Street (by Hiniker pond) by where new walking path leads to. We need blke access going up Lookout Drive!! The Highway 14 trail is far too far out of the way for a bike commuting trip to west upper north. Trails Build pedestrian bridge from Monroe Ave to Riverfront Park in Mankato. Trails Provide trail signs & lane markings from bottom of Hwy 14 trail along Lake St & Lind St to North River Trail along the dike Trails Within true city we only have two walkways to hilltop. (Lee & Hwy14) Trails Promotion and beautification of Rex Macbeth Trail Trails No More \$80,000 bicycle trails!! build a bridge over the Minnesota River for biking or pedestrian use to connect up with the trails along the East side of the River, construct bridge somewhere between Hwy 14 to the North and Subway building to the south. Trails how about user fees for bike path users Trails how about user fees for bike pat	Taylor Library	Have more evening hours at Taylor Library
Trails	Taylor Library	have more evening hours at taylor library
Trails Connect new 14 trail to Sakatah & Red Jacket trails. Fix cracked path at Spring Lake Park Trails (4) Connect the new trail running along HWY 14 from Lor Ray to lower north across HWY 169 to connect with river trail. (4) Connect the new trail running along HWY 14 from Lor Ray to lower north across HWY 169 to connect with river trail. Pedestrian/ biking bridge connecting bottom of Lookout Drive/Lee Blvd with Sibley Park Path over the river. Trails Pedestrian safety on Lor Ray Drive between Howard Drive and Commerce. There are plenty of children walking home on the HWY 14 bridge from Dakota Meadows. Trails Pedestrian safety on Lee Blvd Hill, Barriers. Most unique bicycling loop in the Mankato area for exercise and pure enjoyment push bicycle up "trail from SPRING LAKE PARK to BLUFF PARK" ride loop around Bluff Park (check out Culvers?) COAST downhill on new paved TRAIL to Lake Street follow trail along Hiniker pond to Spring Lake Park take a break there. Trails Pedestrian improvements along Lake Street (by Hiniker pond) by where new walking path leads to. We need blke access going up Lookout Drive!! The Highway 14 trail is far too far out of the way for a bike commuting trip to west upper north. Trails Build pedestrian bridge from Monroe Ave to Riverfront Park in Mankato. Trails Provide trail signs & lane markings from bottom of Hwy 14 trail along Lake St & Lind St to North River Trail along the dike Trails Within true city we only have two walkways to hilltop. (Lee & Hwy14) Trails Wohn one S80,000 bicycle trails No More S80,000 bicycle trails No More S80,000 bicycle trails No More S80,000 bicycle trails and the path users Trails how about user fees for bike path users Trails how about user fees for bike path users Trails how about user fees for bike path users Trails how about user fees for bike path users Trails how about user fees for bike path users Trails how about user fees for bike path users Trails how about user fees for bike path users Trails how about user fe	Trails	Bike trails, tent camping, water fountains on Judson Bottom Road.
Trails Connect new 14 trail to Sakatah & Red Jacket trails. Trails Fix cracked path at Spring Lake Park Trails (4) Connect the new trail running along HWY 14 from Lor Ray to lower north across HWY 169 to connect with river trail. Trails Pedestrian/ biking bridge connecting bottom of Lookout Drive/Lee Blvd with Sibley Park Path over the river. Trails Resurface path around Spring Lake Park. Pedestrian safety on Lor Ray Drive between Howard Drive and Commerce. There are plenty of children walking home on the HWY 14 bridge from Dakota Meadows. Trails Pedestrian safety on Lee Blvd Hill, Barriers. Most unique bicycling loop in the Mankato area for exercise and pure enjoyment push bicycle up "trail from SPRING LAKE PARK to BLUFF PARK" ride loop around Bluff Park (check out Culvers?) COAST downhill on new paved TRAIL to Lake Street follow trail along Hiniker pond to Spring Lake Park take a break there. Trails Pedestrian improvements along Lake Street (by Hiniker pond) by where new walking path leads to. We need blke access going up Lookout Drivel! The Highway 14 trail is far too far out of the way for a bike commuting trip to west upper north. Trails Build pedestrian bridge from Monroe Ave to Riverfront Park in Mankato. Trails Provide trail signs & lane markings from bottom of Hwy 14 trail along Lake St & Lind St to North River Trail along the dike Trails Promotion and beautification of Rex Macbeth Trail Trails Within true city we only have two walkways to hilltop. (Lee & Hwy14) Trails No More \$80,000 bicycle trails! No More \$80,000 bicycle trails! No More \$80,000 bicycle trails! Trails how about user fees for bike path users Trails how about user fees for bike path users Trails how about user lees for bike path users Trails how about user lees for bike path users Trails how about user lees for bike path users Trails how about user lees for bike path users Trails fix up walking trails at Benson Park. Trails how about user lees for bike path users Trails fix up walking trails at Be	Trails	Mile markers on existing trails
Trails (4) Connect the new trail running along HWY 14 from Lor Ray to lower north across HWY 169 to connect with river trail. Trails Pedestrian/ biking bridge connecting bottom of Lookout Drive/Lee Blvd with Sibley Park Path over the river. Trails Resurface path around Spring Lake Park. Pedestrian safety on Lor Ray Drive between Howard Drive and Commerce. There are plenty of children walking home on the HWY 14 bridge from Dakota Meadows. Trails Pedestrian safety on Lee Blvd Hill, Barriers. Most unique bicycling loop in the Mankato area for exercise and pure enjoyment push bicycle up "trail from SPRING LAKE PARK to BLUFF PARK" ride loop around Bluff Park (check out Culvers?) COAST downhill on new paved TRAIL to Lake Street follow trail along Hiniker pond to Spring Lake Park take a break there. Trails Pedestrian improvements along Lake Street (by Hiniker pond) by where new walking path leads to. Trails We need blke access going up Lookout Drive!! The Highway 14 trail is far too far out of the way for a blke commuting trip to west upper north. Trails Build pedestrian bridge from Monroe Ave to Riverfront Park in Mankato. Trails Provide trail signs & lane markings from bottom of Hwy 14 trail along Lake St & Lind St to North River Trail along the dike Trails Promotion and beautification of Rex Macbeth Trail Trails Promotion and beautification of Rex Macbeth Trail Trails No More \$80,000 bicycle trails! Trails No More \$80,000 bicycle trails! build a bridge over the Minnesota River for biking or pedestrian use to connect up with the trails along the East side of the River, construct bridge somewhere between Hwy 14 to the North and Subway building to the south. Trails how about user fees for bike path users Trails how about user fees for bike path users Trails fix up walking trails at Benson Park. Trails fix up walking trails at Benson Park. Trails how about user fees for bike path users Trails how better the North and Subways around the lake they need it bad. Trails High property Devel	Trails	
Pedestrian/ biking bridge connecting bottom of Lookout Drive/Lee Blvd with Sibley Park Path over the river. Trails Resurface path around Spring Lake Park. Pedestrian safety on Lor Ray Drive between Howard Drive and Commerce. There are plenty of children walking home on the HWY 14 bridge from Dakota Meadows. Trails Pedestrian safety on Lee Blvd Hill, Barriers. Most unique bicycling loop in the Mankato area for exercise and pure enjoyment push bicycle up "trail from SPRING LAKE PARK to BLUFF PARK" ride loop around Bluff Park (check out Culvers?) COAST downhill on new paved TRAIL to Lake Street follow trail along Hiniker pond to Spring Lake Park take a break there. Trails Pedestrian improvements along Lake Street (by Hiniker pond) by where new walking path leads to. We need bike access going up Lookout Drive!! The Highway 14 trail is far too far out of the way for a bike commuting trip to west upper north. Trails Build pedestrian bridge from Monroe Ave to Riverfront Park in Mankato. Trails Provide trail signs & lane markings from bottom of Hwy 14 trail along Lake St & Lind St to North River Trail along the dike Trails Within true city we only have two walkways to hilltop. (Lee & Hwy14) Trails Within true city we only have two walkways to hilltop. (Lee & Hwy14) Trails No More \$80,000 bicycle trails!! Trails Within true city we only have two walkways to hilltop. (Lee & Hwy14) Trails No wabout user fees for bike path uses to connect up with the trails along the East side of the River, construct bridge somewhere between Hwy 14 to the North and Subway building to the south. Trails how about user fees for bike path users Trails fix up walking trails at Benson Park. Trails fix up walking trails at Benson Park. Trails Within true city we have only two walkways to Hiltop. (Lee & Hwy 14) Co. Rd 41 is in Country. Tschol Property Help purchase Tscholh property for park - 1 Tschol Property Build a park at the top of Lee Blvd whre the lot is for sale	Trails	Fix cracked path at Spring Lake Park
Trails Resurface path around Spring Lake Park. Pedestrian safety on Lor Ray Drive between Howard Drive and Commerce. There are plenty of children walking home on the HWY 14 bridge from Dakota Meadows. Trails Pedestrian safety on Lee Blvd Hill, Barriers. Most unique bicycling loop in the Mankato area for exercise and pure enjoyment push bicycle up "trail from SPRING LAKE PARK to BLUFF PARK" ride loop around Bluff Park (check out Culvers?) COAST downhill on new paved TRAIL to Lake Street follow trail along Hiniker pond to Spring Lake Park take a break there. Trails Pedestrian improvements along Lake Street (by Hiniker pond) by where new walking path leads to. Trails We need bike access going up Lookout Drive!! The Highway 14 trail is far too far out of the way for a bike commuting trip to west upper north. Trails Build pedestrian bridge from Monroe Ave to Riverfront Park in Mankato. Trails Provide trail signs & lane markings from bottom of Hwy 14 trail along Lake St & Lind St to North River Trail along the dike Trails Within true city we only have two walkways to hilltop. (Lee & Hwy14) Trails Within true city we only have two walkways to hilltop. (Lee & Hwy14) Trails Within true city we only have two walkways to hilltop. (Lee & Hwy14) Trails Build a bridge over the Minnesota River for biking or pedestrian use to connect up with the trails along the East side of the River, construct bridge somewhere between Hwy 14 to the North and Subway building to the south. Trails how about user fees for bike path users Trails too much spent on bike trail down hwy 14 Trails fix up walking trails at Benson Park. Trails Within true city we have only two walkways to Hiltop. (Lee & Hwy 14) Co. Rd 41 is in Country. Tschol Property Develop the Tsohl Property for park - 1 Tschol Property Build a park at the top of Lee Blvd whre the lot is for sale	Trails	(4) Connect the new trail running along HWY 14 from Lor Ray to lower north across HWY 169 to connect with river trail.
Pedestrian safety on Lor Ray Drive between Howard Drive and Commerce. There are plenty of children walking home on the HWY 14 bridge from Dakota Meadows. Trails Pedestrian safety on Lee Blvd Hill, Barriers. Most unique bicycling loop in the Mankato area for exercise and pure enjoyment push bicycle up "trail from SPRING LAKE PARK to BLUFF PARK" ride loop around Bluff Park (check out Culvers?) COAST downhill on new paved TRAIL to Lake Street follow trail along Hiniker pond to Spring Lake Park take a break there. Trails Pedestrian improvements along Lake Street (by Hiniker pond) by where new walking path leads to. We need blike access going up Lookout Drive!! The Highway 14 trail is far too far out of the way for a bike commuting trip to west upper north. Build pedestrian bridge from Monroe Ave to Riverfront Park in Mankato. Trails Provide trail signs & lane markings from bottom of Hwy 14 trail along Lake St & Lind St to North River Trail along the dike. Trails Promotion and beautification of Rex Macbeth Trail Trails Within true city we only have two walkways to hilltop. (Lee & Hwy14) Trails No More \$80,000 bicycle trails!! Trails build a bridge over the Minnesota River for biking or pedestrian use to connect up with the trails along the East side of the River, construct bridge somewhere between Hwy 14 to the North and Subway building to the south. Trails how about user fees for bike path users Trails how about user fees for bike path users Trails too much spent on bike trail down hwy 14 Trails too much spent on bike trail down hwy 14 Trails if xup walking trails at Benson Park. Trails if xup walking trails at Benson Park. Trails Within true city we have only two walkways to Hiltop. (Lee & Hwy 14) Co. Rd 41 is in Country. Tschol Property Develop the Tsohl Property for park - 1 Tschol Property Build a park at the top of Lee Blvd whre the lot is for sale	Trails	Pedestrian/ biking bridge connecting bottom of Lookout Drive/Lee Blvd with Sibley Park Path over the river.
Pedestrian safety on Lor Ray Drive between Howard Drive and Commerce. There are plenty of children walking home on the HWY 14 bridge from Dakota Meadows. Trails Pedestrian safety on Lee Blvd Hill, Barriers. Most unique bicycling loop in the Mankato area for exercise and pure enjoyment push bicycle up "trail from SPRING LAKE PARK to BLUFF PARK" ride loop around Bluff Park (check out Culvers?) COAST downhill on new paved TRAIL to Lake Street follow trail along Hiniker pond to Spring Lake Park take a break there. Trails Pedestrian improvements along Lake Street (by Hiniker pond) by where new walking path leads to. We need bike access going up Lookout Drive!! The Highway 14 trail is far too far out of the way for a bike commuting trip to west upper north. Build pedestrian bridge from Monroe Ave to Riverfront Park in Mankato. Trails Provide trail signs & lane markings from bottom of Hwy 14 trail along Lake St & Lind St to North River Trail along the dike. Trails Promotion and beautification of Rex Macbeth Trail Trails No More \$80,000 bicycle trails!! No More \$80,000 bicycle trails!! Trails build a bridge over the Minnesota River for biking or pedestrian use to connect up with the trails along the East side of the River, construct bridge somewhere between Hwy 14 to the North and Subway building to the south. Trails how about user fees for bike path users Trails how about user fees for bike path users Trails too much spent on bike trail down hwy 14 Trails fix up walking trails at Benson Park. Trails I would like to see new trails around Spring Lake. Replace walkways around the lake they need it bad. Trails Within true city we have only two walkways to Hiltop. (Lee & Hwy 14) Co. Rd 41 is in Country. Tschol Property Develop the Tsohl Property of park - 1 Tschol Property Build a park at the top of Lee Blvd whre the lot is for sale	Trails	Resurface path around Spring Lake Park.
Trails the HWY 14 bridge from Dakota Meadows. Trails Pedestrian safety on Lee Blvd Hill, Barriers. Most unique bicycling loop in the Mankato area for exercise and pure enjoyment push bicycle up "trail from SPRING LAKE PARK to BLUFF PARK" ride loop around Bluff Park (check out Culvers?) COAST downhill on new paved TRAIL to Lake Street follow trail along Hiniker pond to Spring Lake Park take a break there. Trails Pedestrian improvements along Lake Street (by Hiniker pond) by where new walking path leads to. We need blike access going up Lookout Drive!! The Highway 14 trail is far too far out of the way for a bike commuting trip to west upper north. Trails Build pedestrian bridge from Monroe Ave to Riverfront Park in Mankato. Trails Provide trail signs & lane markings from bottom of Hwy 14 trail along Lake St & Lind St to North River Trail along the dike. Trails Promotion and beautification of Rex Macbeth Trail Trails Within true city we only have two walkways to hilltop. (Lee & Hwy14) Trails No More \$80,000 bicycle trails!! Trails build a bridge over the Minnesota River for biking or pedestrian use to connect up with the trails along the East side of the River, construct bridge somewhere between Hwy 14 to the North and Subway building to the south. Trails how about user fees for bike path users Trails how about user fees for bike path users Trails too much spent on bike trail down hwy 14 Trails fix up walking trails at Benson Park. Trails fix up walking trails at Benson Park. Trails Within true city we have only two walkways to Hiltop. (Lee & Hwy 14) Co. Rd 41 is in Country. Tschol Property Develop the Tsohl Property Develop the Tsohl Property Develop the Tsohl property for park - 1 Tschol Property Build a park at the top of Lee Blvd whre the lot is for sale	T 1	Pedestrian safety on Lor Ray Drive between Howard Drive and Commerce. There are plenty of children walking home on
Most unique bicycling loop in the Mankato area for exercise and pure enjoyment push bicycle up "trail from SPRING LAKE PARK to BLUFF PARK" ride loop around Bluff Park (check out Culvers?) COAST downhill on new paved TRAIL to Lake Street follow trail along Hiniker pond to Spring Lake Park take a break there. Trails Pedestrian improvements along Lake Street (by Hiniker pond) by where new walking path leads to. We need bike access going up Lookout Drive!! The Highway 14 trail is far too far out of the way for a bike commuting trip to west upper north. Trails Build pedestrian bridge from Monroe Ave to Riverfront Park in Mankato. Trails Provide trail signs & lane markings from bottom of Hwy 14 trail along Lake St & Lind St to North River Trail along the dike Trails Promotion and beautification of Rex Macbeth Trail Trails Within true city we only have two walkways to hilltop. (Lee & Hwy14) Trails No More \$80,000 bicycle trails!! Trails build a bridge over the Minnesota River for biking or pedestrian use to connect up with the trails along the East side of the River, construct bridge somewhere between Hwy 14 to the North and Subway building to the south. Trails how about user fees for bike path users Trails how about user fees for bike path users Trails anything with biking, walking areas, historic, dog parks, other activities. Trails fix up walking trails at Benson Park. Trails fix up walking trails at Benson Park. Trails Within true city we have only two walkways to Hiltop. (Lee & Hwy 14) Co. Rd 41 is in Country. Tschol Property Develop the Tsohl Property Tschol Property Help purchase Tschohl property for park - 1 Tschol Property Build a park at the top of Lee Blvd whre the lot is for sale	iraiis	
LAKE PARK to BLUFF PARK" ride loop around Bluff Park (check out Culvers?) COAST downhill on new paved TRAIL to Lake Street follow trail along Hiniker pond to Spring Lake Park take a break there. Trails Pedestrian improvements along Lake Street (by Hiniker pond) by where new walking path leads to. We need blike access going up Lookout Drive!! The Highway 14 trail is far too far out of the way for a bike commuting trip to west upper north. Trails Build pedestrian bridge from Monroe Ave to Riverfront Park in Mankato. Provide trail signs & lane markings from bottom of Hwy 14 trail along Lake St & Lind St to North River Trail along the dike. Trails Promotion and beautification of Rex Macbeth Trail Trails Within true city we only have two walkways to hilltop. (Lee & Hwy14) Trails No More \$80,000 bicycle trails!! Duild a bridge over the Minnesota River for biking or pedestrian use to connect up with the trails along the East side of the River, construct bridge somewhere between Hwy 14 to the North and Subway building to the south. Trails how about user fees for bike path users Trails anything with biking, walking areas, historic, dog parks, other activities. Trails too much spent on bike trail down hwy 14 Trails fix up walking trails at Benson Park. Trails li would like to see new trails around Spring Lake. Replace walkways around the lake they need it bad. Trails Within true city we have only two walkways to Hiltop. (Lee & Hwy 14) Co. Rd 41 is in Country. Tschol Property Develop the Tsohl Property Tschol Property Build a park at the top of Lee Blvd whre the lot is for sale	Trails	Pedestrian safety on Lee Blvd Hill, Barriers.
Trails We need bike access going up Lookout Drive!! The Highway 14 trail is far too far out of the way for a bike commuting trip to west upper north. Trails Build pedestrian bridge from Monroe Ave to Riverfront Park in Mankato. Trails Provide trail signs & lane markings from bottom of Hwy 14 trail along Lake St & Lind St to North River Trail along the dike. Trails Promotion and beautification of Rex Macbeth Trail Trails Within true city we only have two walkways to hilltop. (Lee & Hwy14) Trails No More \$80,000 bicycle trails!! build a bridge over the Minnesota River for biking or pedestrian use to connect up with the trails along the East side of the River, construct bridge somewhere between Hwy 14 to the North and Subway building to the south. Trails how about user fees for bike path users Trails how about user fees for bike path users Trails anything with biking, walking areas, historic, dog parks, other activities. Trails too much spent on bike trail down hwy 14 Trails fix up walking trails at Benson Park. Trails I would like to see new trails around Spring Lake. Replace walkways around the lake they need it bad. Trails Within true city we have only two walkways to Hiltop. (Lee & Hwy 14) Co. Rd 41 is in Country. Tschol Property Develop the Tsohl Property Tschol Property Help purchase Tschohl property for park - 1 Tschol Property Build a park at the top of Lee Blvd whre the lot is for sale	Trails	ŁAKE PARK to BLUFF PARK" ride loop around Bluff Park (check out Culvers?) COAST downhill on new paved TRAIL to
Trails We need bike access going up Lookout Drive!! The Highway 14 trail is far too far out of the way for a bike commuting trip to west upper north. Trails Build pedestrian bridge from Monroe Ave to Riverfront Park in Mankato. Trails Provide trail signs & lane markings from bottom of Hwy 14 trail along Lake St & Lind St to North River Trail along the dike. Trails Promotion and beautification of Rex Macbeth Trail Trails Within true city we only have two walkways to hilltop. (Lee & Hwy14) Trails No More \$80,000 bicycle trails!! build a bridge over the Minnesota River for biking or pedestrian use to connect up with the trails along the East side of the River, construct bridge somewhere between Hwy 14 to the North and Subway building to the south. Trails how about user fees for bike path users Trails how about user fees for bike path users Trails anything with biking, walking areas, historic, dog parks, other activities. Trails too much spent on bike trail down hwy 14 Trails fix up walking trails at Benson Park. Trails I would like to see new trails around Spring Lake. Replace walkways around the lake they need it bad. Trails Within true city we have only two walkways to Hiltop. (Lee & Hwy 14) Co. Rd 41 is in Country. Tschol Property Develop the Tsohl Property Tschol Property Help purchase Tschohl property for park - 1 Tschol Property Build a park at the top of Lee Blvd whre the lot is for sale	Trails	Pedestrian improvements along Lake Street (by Hiniker nord) by where new walking nath leads to
to west upper north. Trails Build pedestrian bridge from Monroe Ave to Riverfront Park in Mankato. Trails Provide trail signs & lane markings from bottom of Hwy 14 trail along Lake St & Lind St to North River Trail along the dike Promotion and beautification of Rex Macbeth Trail Trails Within true city we only have two walkways to hilltop. (Lee & Hwy14) Trails No More \$80,000 bicycle trails!! build a bridge over the Minnesota River for biking or pedestrian use to connect up with the trails along the East side of the River, construct bridge somewhere between Hwy 14 to the North and Subway building to the south. Trails how about user fees for bike path users Trails anything with biking, walking areas, historic, dog parks, other activities. Trails too much spent on bike trail down hwy 14 Trails fix up walking trails at Benson Park. Trails I would like to see new trails around Spring Lake. Replace walkways around the lake they need it bad. Within true city we have only two walkways to Hiltop. (Lee & Hwy 14) Co. Rd 41 is in Country. Tschol Property Develop the Tsohl Property Tschol Property Build a park at the top of Lee Blvd whre the lot is for sale		
Trails Build pedestrian bridge from Monroe Ave to Riverfront Park in Mankato. Provide trail signs & Iane markings from bottom of Hwy 14 trail along Lake St & Lind St to North River Trail along the dike. Promotion and beautification of Rex Macbeth Trail Trails Within true city we only have two walkways to hilltop. (Lee & Hwy14) Trails No More \$80,000 bicycle trails!! build a bridge over the Minnesota River for biking or pedestrian use to connect up with the trails along the East side of the River, construct bridge somewhere between Hwy 14 to the North and Subway building to the south. Trails how about user fees for bike path users Trails anything with biking, walking areas, historic, dog parks, other activities. Trails too much spent on bike trail down hwy 14 Trails fix up walking trails at Benson Park. Trails I would like to see new trails around Spring Lake. Replace walkways around the lake they need it bad. Within true city we have only two walkways to Hiltop. (Lee & Hwy 14) Co. Rd 41 is in Country. Develop the Tsohl Property Tschol Property Help purchase Tschohl property for park - 1 Tschol Property Build a park at the top of Lee Blvd whre the lot is for sale	Trails	
Provide trail signs & lane markings from bottom of Hwy 14 trail along Lake St & Lind St to North River Trail along the dike. Trails Promotion and beautification of Rex Macbeth Trail Trails Within true city we only have two walkways to hilltop. (Lee & Hwy14) Trails No More \$80,000 bicycle trails!! build a bridge over the Minnesota River for biking or pedestrian use to connect up with the trails along the East side of the River, construct bridge somewhere between Hwy 14 to the North and Subway building to the south. Trails how about user fees for bike path users Trails anything with biking, walking areas, historic, dog parks, other activities. Trails too much spent on bike trail down hwy 14 Trails fix up walking trails at Benson Park. Trails I would like to see new trails around Spring Lake. Replace walkways around the lake they need it bad. Trails Within true city we have only two walkways to Hiltop. (Lee & Hwy 14) Co. Rd 41 is in Country. Tschol Property Develop the Tsohl Property Tschol Property Help purchase Tschohl property for park - 1 Tschol Property Build a park at the top of Lee Blvd whre the lot is for sale	Trails	
Trails Within true city we only have two walkways to hilltop. (Lee & Hwy14) Trails No More \$80,000 bicycle trails!! build a bridge over the Minnesota River for biking or pedestrian use to connect up with the trails along the East side of the River, construct bridge somewhere between Hwy 14 to the North and Subway building to the south. Trails how about user fees for bike path users Trails anything with biking, walking areas, historic, dog parks, other activities. Trails too much spent on bike trail down hwy 14 Trails fix up walking trails at Benson Park. Trails I would like to see new trails around Spring Lake. Replace walkways around the lake they need it bad. Trails Within true city we have only two walkways to Hiltop. (Lee & Hwy 14) Co. Rd 41 is in Country. Tschol Property Develop the Tsohl Property Tschol Property Help purchase Tschohl property for park - 1 Tschol Property Build a park at the top of Lee Blvd whre the lot is for sale	Trails	Provide trail signs & lane markings from bottom of Hwy 14 trail along Lake St & Lind St to North River Trail along the dike.
Trails Within true city we only have two walkways to hilltop. (Lee & Hwy14) Trails No More \$80,000 bicycle trails!! build a bridge over the Minnesota River for biking or pedestrian use to connect up with the trails along the East side of the River, construct bridge somewhere between Hwy 14 to the North and Subway building to the south. Trails how about user fees for bike path users Trails anything with biking, walking areas, historic, dog parks, other activities. Trails too much spent on bike trail down hwy 14 Trails fix up walking trails at Benson Park. Trails I would like to see new trails around Spring Lake. Replace walkways around the lake they need it bad. Trails Within true city we have only two walkways to Hiltop. (Lee & Hwy 14) Co. Rd 41 is in Country. Tschol Property Develop the Tsohl Property Tschol Property Help purchase Tschohl property for park - 1 Tschol Property Build a park at the top of Lee Blvd whre the lot is for sale	Trails	Promotion and heautification of Rex Macheth Trail
Trails No More \$80,000 bicycle trails!! build a bridge over the Minnesota River for biking or pedestrian use to connect up with the trails along the East side of the River, construct bridge somewhere between Hwy 14 to the North and Subway building to the south. Trails how about user fees for bike path users Trails anything with biking, walking areas, historic, dog parks, other activities. Trails too much spent on bike trail down hwy 14 Trails fix up walking trails at Benson Park. I would like to see new trails around Spring Lake. Replace walkways around the lake they need it bad. Trails Within true city we have only two walkways to Hiltop. (Lee & Hwy 14) Co. Rd 41 is in Country. Tschol Property Develop the Tsohl Property Help purchase Tschohl property for park - 1 Tschol Property Build a park at the top of Lee Blvd whre the lot is for sale		
build a bridge over the Minnesota River for biking or pedestrian use to connect up with the trails along the East side of the River, construct bridge somewhere between Hwy 14 to the North and Subway building to the south. Trails how about user fees for bike path users Trails anything with biking, walking areas, historic, dog parks, other activities. Trails too much spent on bike trail down hwy 14 Trails fix up walking trails at Benson Park. Trails I would like to see new trails around Spring Lake. Replace walkways around the lake they need it bad. Trails Within true city we have only two walkways to Hiltop. (Lee & Hwy 14) Co. Rd 41 is in Country. Tschol Property Develop the Tsohl Property Tschol Property Help purchase Tschohl property for park - 1 Tschol Property Build a park at the top of Lee Blvd whre the lot is for sale		
Trails how about user fees for bike path users Trails anything with biking, walking areas, historic, dog parks, other activities. Trails too much spent on bike trail down hwy 14 Trails fix up walking trails at Benson Park. I would like to see new trails around Spring Lake. Replace walkways around the lake they need it bad. Within true city we have only two walkways to Hiltop. (Lee & Hwy 14) Co. Rd 41 is in Country. Tschol Property Develop the Tsohl Property Tschol Property Help purchase Tschohl property for park - 1 Tschol Property Build a park at the top of Lee Blvd whre the lot is for sale		build a bridge over the Minnesota River for biking or pedestrian use to connect up with the trails along the East side of the
Trails anything with biking, walking areas, historic, dog parks, other activities. Trails too much spent on bike trail down hwy 14 Trails fix up walking trails at Benson Park. Trails I would like to see new trails around Spring Lake. Replace walkways around the lake they need it bad. Trails Within true city we have only two walkways to Hiltop. (Lee & Hwy 14) Co. Rd 41 is in Country. Tschol Property Develop the Tsohl Property Tschol Property Help purchase Tschohl property for park - 1 Tschol Property Build a park at the top of Lee Blvd whre the lot is for sale		
Trails too much spent on bike trail down hwy 14 Trails fix up walking trails at Benson Park. Trails I would like to see new trails around Spring Lake. Replace walkways around the lake they need it bad. Trails Within true city we have only two walkways to Hiltop. (Lee & Hwy 14) Co. Rd 41 is in Country. Tschol Property Develop the Tsohl Property Tschol Property Help purchase Tschohl property for park - 1 Tschol Property Build a park at the top of Lee Blvd whre the lot is for sale		
Trails fix up walking trails at Benson Park. Trails I would like to see new trails around Spring Lake. Replace walkways around the lake they need it bad. Trails Within true city we have only two walkways to Hiltop. (Lee & Hwy 14) Co. Rd 41 is in Country. Tschol Property Develop the Tsohl Property Tschol Property Help purchase Tschohl property for park - 1 Tschol Property Build a park at the top of Lee Bivd whre the lot is for sale	Trails	<u> </u>
Trails I would like to see new trails around Spring Lake. Replace walkways around the lake they need it bad. Trails Within true city we have only two walkways to Hiltop. (Lee & Hwy 14) Co. Rd 41 is in Country. Tschol Property Develop the Tsohl Property Tschol Property Help purchase Tschohl property for park - 1 Tschol Property Build a park at the top of Lee Bivd whre the lot is for sale		
Trails Within true city we have only two walkways to Hiltop. (Lee & Hwy 14) Co. Rd 41 is in Country. Tschol Property Develop the Tsohl Property Tschol Property Help purchase Tschohl property for park - 1 Tschol Property Build a park at the top of Lee Blvd whre the lot is for sale	Trails	
Tschol Property Develop the Tsohl Property Tschol Property Help purchase Tschohl property for park - 1 Tschol Property Build a park at the top of Lee Blvd whre the lot is for sale	Trails	
Tschol Property Help purchase Tschohl property for park - 1 Tschol Property Build a park at the top of Lee Blvd whre the lot is for sale	Trails	
Tschol Property Build a park at the top of Lee Blvd whre the lot is for sale	Tschol Property	
	Tschol Property	
Tschol Property Save the Tschohl farmstead #1-7	Tschol Property	· · · · · · · · · · · · · · · · · · ·
	Tschol Property	Save the Tschohl farmstead #1-7

Tschol Property	Withoust a doubt, establishing a picnic, park area on the top of Lee / Loray would far outweigh any of the choices listed here. It is a beautifal area of histroic signfiicance. Loosing that area for development would be tragic!!
Tschol Property	100% Make a farm park for people and a dog area on Lee Blvd Hill and LorRay Blvd
Tschol Property	Save the Oak Trees! - Park at Lee & LoRay
Tschol Property	purchase land at top of lee boulevard hill for a nature park
Tschol Property	Join forces with the private sector to develop the Tschol property into a park. I think this would serve the general public
rschol Property	more than a ice arena or aquatic facility at Caswell Park.
Tschol Property	1. Purchase Tscholl Farm for a Park 2. Provide trail signs & Lane markings from bottom of Hwy 14 trail, along Lake St & Lind
rschol rroperty	St. to North River Trail Along the dike.
Tschol Property	Tschol Park
Tschol Property	Tschol Property
Utilities	Read Water Meters electronically, and pay online

CITY OF NORTH MANKATO REQUEST FOR COUNCIL ACTION



	Department: City Engineer	Council Meeting Date: 06/06/16
TITLE OF ISSUE: Consider Resolution Improvement.	Adopting Assessment for Proj	ect No. 15-02ABCDEF Roe Crest Drive
BACKGROUND AND SUPPLEMENTA preparation of an assessment roll and se earlier in the evening.		20, 2016 City Council ordered the ne 6, 2016. The Public Hearing was held
REQUESTED COUNCIL ACTION: Ad Crest Drive Improvement.	lopt Resolution Adopting Asses	If additional space is required, attach a separate sheet sment for Project No. 15-02ABCDEF Roe
For Clerk's Use:	SUPPORT	ING DOCUMENTS ATTACHED
Motion By: Second By: Vote Record: Aye Freyberg Spears Steiner Norland Dehen	Resolution Ordinar X Other (specify)	Assessment Roll
Workshop X Regular Meeting Special Meeting	Refer Table Other	until:

RESOLUTION ADOPTING ASSESSMENT FOR PROJECT NO. 15-02ABCDEF ROE CREST DRIVE IMPROVEMENT

WHEREAS, pursuant to proper notice duly given as required by law, the Council has met and heard and passed upon all objections to the proposed assessments for Project No. 15-02ABCDEF Roe Crest Drive Improvement;

NOW, THEREFORE, BE IT RESOLVED BY THE CITY COUNCIL OF THE CITY OF NORTH MANKATO, MINNESOTA, as follows:

- 1. Such proposed assessment, a copy of which is attached hereto and made a part hereof, is hereby accepted and shall constitute the special assessment against the lands named therein. Each tract of land therein included is hereby found to be benefited by the improvement in the amount of the assessment levied against it.
- 2. Such assessment shall be payable in equal annual installments extending over a period of fifteen (15) years and the first of the installments shall be payable on or before the first Monday in January in 2017, and shall bear interest at the rate of (2%) greater than the average coupon interest rate of the bonds, rounded to the nearest quarter of a percent, from December 16, 2016.
- 3. The owner of any property so assessed, may at any time, prior to December 16, 2016, pay the whole of the assessment on such property with interest accrued to the date of payment to the City Finance Director; and he may, at any time thereafter, pay to the County Treasurer, the entire amount of the assessment remaining unpaid with interest accrued to December 31 of the year in which such payment is made. Such payment must be made before November 15 or interest will be charged through December 31 of the next succeeding year.
- 4. The Clerk shall transmit a certified duplicate of this assessment to the County Auditor to be extended on the tax lists of the County, and such assessments shall be collected and paid over in the same manner as other municipal taxes.

Adopted by the City Council this 6	^{3m} day of June 2016.	
	Mayor	
City Clerk		

		ž	\neg	Α3	۵	4	Ľ'n	6	7	2	4	10	=	ž.	ü		55	6	17	<u>6</u>	19	20	21		ಜ	24	25	26	27	28	
		ž	PIN 18.769,0020			PIN 18.769.0020	PIN 18.769.0020		1	PIN 18.769.0020		PIN 18.769.0020	PIN 18.769.0020	PIN 18.769.0020	PIN 18,769.0020	PIN 18.769.0020	PIN 18.769.0020	PIN 18,769,0020	PIN 18.769.0020	PIN 18.769.0020	PIN 18.769.0020	PIN 18.769.0020	PłN 18.769.0020	ŧ.	E	PIN 18,769,0020	PIN 18.769.0020	PIN 18.769,0020	PIN 18.769,0020	PIN 18.769.0020	
		JELIN ROMINO MARTICORA	NANCY SULLIVAN TRUST	ROGER AND NANCY SCHMIDT	DARREN V. JOHNSON	CHRISTOPHER AND DENISE PAINT 12028 ROE CREST DRIVE	DENNIS & JUDITH STOVER	WAYNE & BEVERLY JOHNSON	GREGORY & DEBRA ANDERSON	ALLAN & MARSHA HACKBARTH	PAUL A. PREW	LOREN & ELDA DUBKE LE ETAL	BONNIE FOUDRAY TRUST	RANDY AND ROBYN LUNDSTEN	GREGORY & ANGELA SCHUMACHER2044 ROE CREST DRIVE	MICHELLE M. HARGRAVE STEPHEN K. COYLE	GREG & ELIZABETH WARNER	ANN F. RIPLEY	BRADLEY & AMANDA WALSH	DIANE BENSON	11000 T 80011	GARY & JEAN ZANDSTRA	ASHLEY BARDEN	RICHARD & KAREN NEUBERT	KEVIN & JESSICA WATERSTREET	JASON & KIMBERLY BROWN	JEFFREY & JAN WILLAERT	WM C. & JANET MICKELSON	SCOTT AND CYNTHIA MORRISON	WILBERT & SARAH SANDERS	
		PROPERTY ADDRESS	2022 ROE CREST DRIVE	2024 ROE CREST DRIVE	2026 ROE CREST DRIVE	E2028 ROE CREST DRIVE	2030 ROE CREST DRIVE	2036 ROE CREST DRIVE	2038 ROE CREST DRIVE	2039 ROE CREST DRIVE	2040 ROE CREST DRIVE	2041 ROE CREST DRIVE	2042 ROE CREST DRIVE	2043 ROE CREST DRIVE	ER2044 ROE CREST DRIVE	2045 ROE CREST DRIVE	2047 ROE CREST DRIVE	2049 ROE CREST DRIVE	2051 ROE CREST DRIVE	2053 ROE CREST DRIVE	2055 ROE CREST DRIVE	2057 ROE CREST DRIVE	2059 ROE CREST DRIVE	2061 ROE CREST DRIVE	2063 ROE CREST DRIVE	2065 ROE CREST DRIVE	2067 ROE CREST DRIVE	2112 ROE CREST COURT	2223 CLARE DRIVE	2224 CLARE DRIVE	
	API SO KIDNST	BOR37M	110	110	100	8	100	8	8		100 000	93	8	97		છુ	9	91	91	9	91	91	91	91	91	98		50			
-	LENGTH OF PARCEL ABUTTONG MAPROVELLENT	CORNER SIDE								125				Ĺ	150												125		125	125	
	SAGLLOS									150	_			ļ	125						-		L	_			150	_	145	-i-6	
-	T	CORNER NI	+		ļ					~		ļ			-			_		_				-		_	~	_	≺	~	
	ASS.	MTE ROOF ST		5	8	ŝ	8	8	100	125	66	91	100	91		91	91	91	91	91	91	91	91	91	91	19		ક	_		
	RESESTION OF THE PROPERTY.	COANES FRONT SEDE	٥	0	0	0	0	0	ļ		ļ	<u> </u>	_	-	75		_	-		-	-		_	<u> </u>		<u> </u>	125	_	25	125	
	нстн	JE TOTAL		110	100	100	100	100	100	125	100	91	100	91	75	91	9	91	91	91	91	91	92	91	91	92	155	8	125	125	
				\vdash	⊢	-	-		-	-	-	┡	-	-	-		-	-	-	-	┼	-	ļ	-	-		H	_	H	-	272
-		STREET SY	110.00		├	100.00	100.00	100,00	100.00	125.00	100.00	91.00	100.60	91.00	75.00		91.00	91.00	91.00	91.00	-	91.00	91,00	93,00	91.00	-	125.00	50.00	125.00	125.00	729.00 2
		SYORM SEWER	110.00	110.00	100.00	100.00	100.00	100.00	100.00	125.00	00.001	91.00	100.00	91.00	75,00	91.00	91,00	91.00	91.00	91.00	91.00	91.00	91.00	91.00	91,00	92,00	125.00	50.00	125.00	125.00	2729.00
	SANSTARY	EVCH!		~		-			-	~1			-	_	1	3	*	~		1	-	-	-	-	-	-		-	-	1	28
		Server Server	-	-		-	-	-					<i>,</i> ,		.,					-	_	-	-	_		-	-	-	-	1	28
		CACH)	-	_	_	-	-		-4	~			-		-	-	-	-	-	-	_	_	-		-	-	-	_			28
1		(pacy)	_	-	-	-	-	<u>-</u>					-		-	1	-	-	_	-			-	_	_	-	_	-		~-	23
1	STREET	S CE	\$10.508.59	\$10,508.59	\$9,553,26	\$9,553.26	\$9,553,26	\$9.553.26	\$9.553.26	\$11,941,57	\$9.553.26	\$8,693.47	\$9,553.26	\$8.693.47	\$7,164,94	\$8,693,47	\$8,693,47	\$8,693.47	\$8,693,47	\$8,693,47	\$8,693,47	\$8.693.47	\$8,693.47	\$8,693,47	\$8,693,47	\$8,789.00	\$11,941.57	\$4,776.63	\$11.941.57	\$11,941.57	\$260,708.45
	STORES	(FWE)	ψ,	9 \$4,082.28	\$3,711.16	\$3,711.16	\$3,711.16	\$ \$3,711.16	\$ \$3,711.16	7 \$4.638.95	\$ \$3,711.16	33,377.16	\$3,711.16	\$3,377,16	\$2,783,37	\$3.377.16	\$3,377,16	\$3,377.16	\$3,377,16	\$3,377.16	\$3,377,16	\$3,377,16	\$3,377,16	\$3,377,16	\$3,377,16	\$3,414.27	7 \$4,638.95	\$1,855.58	7 \$4,638.95	7 \$4.638.95	15 \$101.277.66
-	SANKARY STORM SEWER SEVER MANUAR 40%		 	ļ	 	-	┼	┼			+		+	+	+		+	+					₩	+	+	-	+	├			
	ANTEASY ANTEASY ANTEASY	(LACH)	\$1,966,23	\$1,966.23	\$1,966.23	\$1,966.23	\$1,966.23	\$1,966.23	\$1,966.23	\$1,966.23	\$1,966.23	\$1,966.23	\$1,966.23	\$1.966.23	\$1,966.23	\$1,966.23	\$1,966,23	\$1,966.23	\$1,966.23	\$1,966.23	\$1,966.23	\$1.966.23	\$1,966,23	\$1,966.23	\$1,966,23	\$1,966.23	\$1.966.23	\$1,966.23	\$1.966.23	\$1,966.23	\$55,054,53
	WATERMAN MARCING 40%	(EYCH)	\$2,632.26	\$2,632.26	\$2,632,26	\$2.632.26	\$2.632.26	\$2,632.26	\$2,632.26	\$2,632,26	\$2,632.26	\$2,632.26	\$2,632.26	\$2.632.26	\$2,632.26	\$2,632.26	\$2,632,26	\$2.632.26	\$2.632.26	\$2,632.26	\$2,632.26	\$2,632.26	\$2,632,26	\$2,632.26	\$2,632.26	\$2,632,26	\$2,632.26	\$2,632.26	\$2,632.26	\$2,632.26	\$73,703,22
	SANITARY SCINCR SERVACE 100%	(EACH)	\$1,426.52	\$1,426.52	\$1,426.52	\$1,426.53	\$1,426.52 \$1,851.94 \$21,141.37	\$1,426.5	\$1,426.50	\$1,426.5	\$1,426.53	\$1,426.52 \$1,851.94 \$19,947.57	\$1,426.52 \$1,851.94 \$21,141.37	\$1,426.52	\$1,426.5	\$1,426.5	\$1,426.50	\$1,426.52	\$1,426.50	\$1,426.5	\$1,426.52	\$1,426.52	\$1,426.52	\$1,426.53	\$1,426.52	\$1,426.52	\$1,426.52 \$1,851.94 \$24,457.47	\$1,426.52	\$1,426.52	\$1,426.52	\$39 942 43
	WAIER SERVICE 100%	(EACH)	\$1,426.52 \$1,851.94	51,851.94	\$1,426.52 \$1,851.94	\$1,426.52 \$1,851.94	2 \$1,851.9	\$1,426.52 \$1,851.94	\$1,426.52 \$1,851.94	\$1,426.52 \$1,851.94	\$1,426.52 \$1,851.94	\$1,851.9	\$1,851.9	\$1,426.52 \$1,851.94	\$1,426.52 \$1,851.94	\$1,426.52 \$1.851.94	\$1,426.52 \$1,851.94	\$1.851.94	\$1,426.52 \$1,851.94 \$19,947.57	\$1,426.52 \$1,851.94	\$1,426.52 \$1,851.94	\$1,851.94	\$1,851.94	\$1,426.52 \$1,851.94	\$1,426.52 \$1,851.94	\$1,426.52 \$1,851.94	\$1,851.9	\$1,851.94	\$1,851.94	\$1,426.52 \$1,851.94	3 551 854 28
_		SUBTOTAL	\$22,467.81	¥ \$22,467.81	\$21,141.37	\$21,141.37	\$21.14	\$21,141.37	\$21,141.37	¥ \$24,457,47	\$21,141.37	\$19.94	\$21,14	M \$19.947.57	\$17,825,26	H S19,947.57	\$19,947,57	\$19,947.57	\$19,94	\$19,947.57	\$19,947.57	\$19,947.57	H \$18.947.57		\$19,947.57	\$20,080,21	\$24,45	4 S14,509.16		4 S24,457.47	28 5582 540 57
_	 {	<u> </u>		7.81 \$8.000.00	1.37 \$8,000.00	-	1.37 \$8,000.00	-	-		1.37 \$8.000.00	7.57 \$8.000.00	1.37 \$8,000.00	7.57 \$8,000.00	5.26 \$8,000.00	7.57 \$8,000.00	7,57 \$8,000.00		7.57 \$8,000.00	7.57 \$8,000.00	7.57 \$8,000.00	+	ļ			0.21 \$8,000,00	7.47 \$8,000.00	-	+-	-	10.57
		AGCECSHENT SUBT	\$8,000.00 \$8.	↓	 	\$8,000.00 \$8,		\$8.000.00 \$8.	\$8.000.00 \$8.	\$8,000.00 \$9,	1	+-	-	+	+	+	+	+	+			\$8,000.00 \$8.	\$8,000,00 \$8.	\$8,000,00 \$8,	\$8,000.00 \$8.			\$8,000.00 \$8.	\$8,000.00 \$8.	\$8,000.00 \$8.	\$222
		ASSIST AT ASSISTANCE AT	\$3,000.00 \$	\$8,000.00	\$8,000.00 \$	\$8,000.00 \$	\$8,000.00 \$	\$8,000.00 S	\$8,000.00	\$9,000.00 \$	\$8,000.00 S	\$8,000.00 \$	\$8,000,00 \$	\$8,000.00 \$	\$8,000,00 S	\$3,000.00 S	\$8,000.00 \$	\$8,000.00 \$	\$8,000.00 S	\$8,000.00	\$8,000.00	\$8,000.00	\$ 00.000.88	\$8,000.00 \$	\$8,000.00	\$ 00.000.88	\$8,000.00	\$8,000.00 \$	\$8,000.00 \$	\$8,000.00 \$	_
		PHAL AGEESSMENT	\$8,000.00	\$8,000.00	\$8,000.00	\$8,000.00	\$8,000.00	\$8,000.00	\$8,000.00	\$8,000,00	\$8,000.00	\$8,000.00	\$8,000.00	\$8,000.00	\$8,000.00	\$8,000.00	\$8,000.00	\$8,000.00	\$8,000.00	\$8,000.00	\$8,000.00	\$8,000.00	\$8,000.00	\$8,000.00	\$8,000.00	\$8,000.00	\$8,000.00	\$8,000.00	\$8,000.00	\$8,000.00	5224 000 00

CITY OF NORTH MANKATO REQUEST FOR COUNCIL ACTION



Agenda Item: #13D	Department: City Engineer	Council Meeting Date: 06/06/16
TITLE OF ISSUE: Consider Resolution	Awarding Bid for Project	No. 15-02ABCDEF Roe Crest Drive
Improvement.	g	
1		
		April 4, 2016 the City Council approved the
		or Project No. 15-02ABCDEF. Before you is a
resolution awarding the bid to low bidd	er Holtmeier Construction,	Inc.
		If additional space is required, attach a separate sheet
REQUESTED COUNCIL ACTION: Ad	lopt Resolution Awarding I	Bid for Project No. 15-02ABCDEF Roe Crest
Drive Improvement.	•	•
For Clerk's Use:	STIDDO	ORTING DOCUMENTS ATTACHED
	SUFFO	RTING DOCUMENTS ATTACHED
Motion By:	Resolution Ord	dinance Contract Minutes Map
Second By:		
	X	
Vote Record: Aye Nay		
Freyberg	Other (specif	ý)
Spears		
Steiner Norland		
Dehen		
Benen		
Workshop	I	Refer to:
X Regular Meeting		Γable until:
		-
Special Meeting		Other:

RESOLUTION NO.

RESOLUTION AWARDING BID FOR PROJECT NO. 15-02ABCDEF ROE CREST DRIVE IMPROVMENT

WHEREAS, pursuant to an advertisement for bids concerning Project No. 15-02ABCDEF Roe Crest Drive Improvement, four (4) bids were received, opened, and tabulated according to law, and

WHEREAS, the following bids were received complying with the advertisement:

Bidder	Bid Amount
Holtmeier Construction, Inc.	\$1,043,422.39
OMG Midwest, Inc (SMC)	\$1,109,605.55
GM Contracting, Inc.	\$1,145,328.62
Geislinger & Sons	\$1,209,196.00
Engineer's Estimate	\$1,107,792,75

AND WHEREAS, Holtmeier Construction, Inc. is the lowest responsible bidder;

NOW, THEREFORE, BE IT RESOLVED BY THE CITY COUNCIL OF THE CITY OF NORTH MANKATO, MINNESOTA, as follows:

- 1. The City Council hereby awards the Base Bid to Holtmeier Construction, Inc. in the amount of \$1,043,422.39.
- 2. The City Council hereby rejects the bids from OMG Midwest, INC, GM Contracting, Inc and Geislinger & Sons.
- 3. The Mayor and City Clerk are hereby authorized and directed to enter into a contract with Holtmeier Construction, Inc. of Mankato, Minnesota in the name of the City of North Mankato, for such improvement according to the plans and specifications approved by the City Council and on file in the Office of the City Clerk.
- 4. The City Clerk is hereby authorized and directed to retain the deposits of the successful bidder until a contract has been signed.

Adopted by the City Council this 6th day of June 2016.

	Mayor	
Attest:		
City Clerk	······	

CITY OF NORTH MANKATO **BUDGET CALENDAR FISCAL YEAR 2017 BUDGET**

July 29	Deadline for Department of Revenue to certify Local Government Aid to be paid in 2017.
August 1	Last day for officers of volunteer firefighters' relief association paying lump sum pensions to estimate accrued liability of the fund for the following year and certify requirements to the City Council.
August 15 (6:00 p.m.)	Council Budget Workshop.
September 6 (6:00 p.m.)	Council Budget Workshop.
September 19	The City Council adopts the proposed property tax levy and announces the time and place of a future city council meeting at which the budget and levy will be discussed and public input allowed, prior to final budget and levy determination. This public input meeting must occur after Nov. 23 and before December 26, and must start at or after 6 p.m. The time and place of the public input meeting must be included in the minutes but newspaper publication of the minutes is not required.
September 30	Deadline for City to adopt proposed budget by resolution and certify to the county auditor the proposed property tax levy for taxes payable in the following year. Cities must provide the county auditor with the following information: The time and place of the meeting at which the budget and levy will be discussed and public input allowed. (Again, meeting must occur after Nov. 23 and before December 26, and must not start before 6 p.m.), a phone number that city tax payers may call if they have questions related to the auditor's property tax notice; this does not require listing a private phone number, and an address where comments will be received by mail.
November 11 - 24	Period for county auditors to prepare and county treasurers to mail parcel specific notices of proposed tax levies to taxpayers.
November 23	Publish notice of public hearing (not less than 7 days and not more than 30 days before the event).
November 23 - December 26	Period for counties, cities and school districts to hold public hearings to adopt final tax levies.
December 5	City Council holds required Public Hearing for 2017 Budget and 2017-2021 Capital Improvement Plan (1st hearing).
December 19	City Council holds Public Hearing (continuation hearing, if necessary).
December 19	City Council adopts 2017 Budget and Tax Levy and 2017-2021 Capital Improvement Plan.
December 26	Deadline for City to certify final tax levy to county auditor (on or before five working days after December 20 in each year).
December 26	Deadline for cities to certify compliance with Truth in Taxation law to Department of Revenue.
December 28	Deadline for cities to file the Property Tax Levy Report with the Department of Revenue.
January 31	Deadline to submit summary budget information to State Auditor and to publish budget summary in newspaper.